NOTICE!!

These documents have been scanned!

Do not place un-scanned documents beneath this notice!

Do not remove this notice from this file!

GPO Jacket No. 560-102
Print Order 61540
Rise Business Services, LLC
Job=AZ15 7/11/2019



Box Number= AZ15156



Claim Begin-End: AMC352947-AMC352948

1 Initial Receipt



Recipi

United States Department of the Interior Bureau of Land Management

BUSINESS & SUPPORT SVCS DIV 222 N CENTRAL AVE PHOENIX, AZ 85004 -2203 Phone: (602) 417-9200



Transaction #: 46482

Date of Transaction: 12/09/1999

Commodity: LOCATABLE MINERALS Subject: MINING CLAIMS

CUSTOMER: DANIEL G BERGEN 13088 N 84TH LN PEORIA, AZ 85381

ENTERED IN COMPUTER 12/13/99 SE

LINE #	QTY	ACTION / PRODUCT	REMARKS	UNIT PRICE	TOTAL
1	2	CERTIFICATE OF LOCATION SVC CHARGE \$10 (1930)		\$10.00	\$20,00
2	2	LOCATION FEE \$25 (1993) \$25.00		\$50.00	
3	2	MAINTENANCE FEE \$100 (1993)		\$100.00	\$200.00

Transaction #: 46486

Date of Transaction: 12/09/1999

Commodity: IAC PRODUCTS Subject: COPIES

LINE #	QTY	ACTION / PRODUCT	REMARKS	UNIT PRICE	TOTAL
1	: 16	CASEFILE/DOCUMENT COPIES / COPIES (B/W UP TO 11X17)-\$.13/P		\$0.13	\$2.08
				TOTAL	\$272.08

	PAYMENT INFO	
1	AMOUNT: \$272.08	POSTMARKED N/A
	TYPE: CASH	RECÈIVED: 12/09/1999
	NAME:	

·		
	REMARKS	
	REMARKS	
	······	
		······································

CASE SERIAL NUMBER INFORMATION				
TRNS # LINE # CASES				
46482	1	AMC352947 , AMC352948		
46482	2	AMC352947 , AMC352948		
46482	3	AMC352947 , AMC352948		

This receipt was generated by the automated BLM Collections and Billings System and is a paper representation of a portion of

NOTICE!!

These documents have been scanned!

Do not remove this notice from this file!

Do not place un-scanned documents beneath this notice!

GPO Jacket No. 560-102 Print Order 61540 Rise Business Services, LLC Job=AZ15 7/11/2019

Box Number= AZ15156

Claim Begin-End: AMC352947-AMC352948

2 Correspondence

SENDER: COMPLETE THIS SECTION 🗼 🦠 🔭	COMPLETE THIS SECTION ON DELIVERY	
 Complete items 1, 2, and 3. Also complete item 4 if Restricted Delivery is desired. Print your name and address on the reverse so that we can return the card to you. Attach this card to the back of the mailpiece, or on the front if space permits. Article Addressed to: LAUREN CARTER 3045 W. PALMAIRE AVE. PHOENIX AZ 85051-8443 9310/RM/AMC352947 	A. Signature X	
	☐ Registered ☐ Return Receipt for Merchandise ☐ Insured Mail ☐ Collect on Delivery	
- H	4. Restricted Delivery? (Extra Fee) ☐ Yes	
2. Article Number (Transfer from service label)	0150/0000 5453 3178	
PS Form 3811, July 2013 Domestic Ret	urn Receipt	

to MON , Id



First-Class Mail Postage & Fees Paid USPS Permit No. G-10

Phi to t

• Sender: Please print your name, address, and ZIP+4® in this box•

U.S. Department of the Interior Bureau Of Land Management Arizona State Office One North Central Avenue Phoenix, AZ 85004-4427

INT

արովոկուսութերություն արդակուկի անություն



BUREAU OF LAND MANAGEMENT

Arizona State Office
One North Central Avenue, Suite 800
Phoenix, Arizona 85004-4427
www.blm.gov/az/
NOV 0 4 2014



In Reply Refer To: 3800 (9310) RM AMC352947

CERTIFIED MAIL - RETURN RECEIPT REQUESTED 7014 0150 0000 5453 3178

NOTICE

LAUREN CARTER 3045 W. PALMAIRE AVE. PHOENIX, AZ 85051-8443

BULL CHIP, BUTT UGLY AMC352947, AMC352948

Maintenance Fee Waiver Held for Rejection

This office received the Maintenance Fee Waiver Certification (waiver) for the above listed mining claim(s). The waiver is not properly completed and does not meet the annual filing requirements.

In accordance with 43 Code of Federal Regulations (CFR) 3835.10, the name, address, and original signatures of all owners of the mining claim must be included on the waiver form. Please correct the discrepancy as noted below:

- 1. The waiver is signed by an agent; however, the agent signed the owners name and not his own. If an agent signs, he should sign his own name, print his name and identify himself as signing on behalf of an owner.
- 2. No Power of Attorney was provided giving the agent authority to sign on behalf of Lou Olsen.

In order to correct the defect in the waiver, per 43 CFR 3835.93, you must provide this office with the requested information within 60 days of your receipt of this notice. If you are unable to provide this information, you have the option of paying the annual maintenance fee of \$155 per claim (\$155 per 20 acres for placer claims larger than 20 acres). If we do not receive the requested corrections within the 60 day time frame, the claim(s) will be declared forfeited and closed.

Please include your AMC serial number on all correspondence. If additional information is required, please contact RéAnn Myers at 602-417-9413.

Sincerely,

Rebecca Heick

Acting Deputy State Director Lands and Minerals Division

Robecca Heick

2 Enclosures:

- 1 Copy of submitted waiver
- 2 Additional Owners



USPS Tracking™



Tracking Number: 70140150000054533178

Updated Delivery Day: Saturday, November 8, 2014

Product & Tracking Information

Postal Product:

Features:

Certified Mail™

STATUS OF ITEM

November 19, 2014, 1:24 pm

Delivered

PHOENIX, AZ 85069

Text Updates

Email Updates

Return Receipt After Mailing

Available Actions

November 8, 2014, 2:03 pm

Notice Left (No Authorized Recipient Available)

PHOENIX, AZ 85051

November 8, 2014, 4:43 am

Arrived at Unit

PHOENIX, AZ 85021

November 8, 2014, 1:47 am

Departed USPS Facility

PHOENIX, AZ 85026

November 7, 2014, 6:04 pm

Arrived at USPS Facility

PHOENIX, AZ 85026

Track Another Package

Tracking (or receipt) number

Track It

HELPFUL LINKS

Contact Us

Site Index

FAQs

ON ABOUT.USPS.COM

About USPS Home

Newsroom

USPS Service Updates

Forms & Publications

Government Services

Careers

OTHER USPS SITES

Business Customer Gateway

Postal Inspectors

Inspector General

Postal Explorer

National Postal Museum

Resources for Developers

LEGAL INFORMATION

Privacy Policy

Terms of Use

FOIA

No FEAR Act EEO Data

Copyright © 2014 USPS. All Rights Reserved.

SENDER: COMPLETE THIS SECTION	COMPLETE THIS SECTION ON DELIVERY	
 Complete items 1, 2, and 3. Also complete item 4 if Restricted Delivery is desired. Print your name and address on the reverse so that we can return the card to you. Attach this card to the back of the mailpiece, or on the front if space permits. 	A. Signature X	
Article Addressed to:	D. Is delivery address different from item 1? If YES, enter delivery address below: NOV 24 P 2: 40	
GARY NEWMAN 10124 CHAPALA CT. N.E. ALBUQUERQUE NM 87111-4920	PHOENIX, ARIZONA	
9310/RM/AMC352947	3. Service Type ☐ Certified Mail® ☐ Priority Mail Express™ ☐ Registered ☐ Return Receipt for Merchandise ☐ Insured Mail ☐ Collect on Delivery 4. Restricted Delivery? (Extra Fee) ☐ Yes	
2. Article Number (Transfer from service label) 7 🛮 1 4	0150 0000 5453 2867	
PS Form 3811, July 2013 Domestic Return Receipt		



First-Class Mail Postage & Fees Paid USPS Permit No. G-10

Sender: Please print your name, address, and ZIP+4® in this box

U.S. Department of the Interior Bureau Of Land Management Arizona State Office One North Central Avenue Phoenix, AZ 85004-4427





BUREAU OF LAND MANAGEMENT Arizona State Office One North Central Avenue, Suite 800 Phoenix, Arizona 85004-4427 www.blm.gov/az/

NOV 0 4 2014

In Reply Refer To: 3800 (9310) RM AMC352947

CERTIFIED MAIL - RETURN RECEIPT REQUESTED 7014 0150 0000 5453 2867

NOTICE

GARY NEWMAN 10124 CHAPALA CT. N.E. ALBUQUERQUE, NM 87111-4920

BULL CHIP, BUTT UGLY AMC352947, AMC352948

Maintenance Fee Waiver Held for Rejection

This office received the Maintenance Fee Waiver Certification (waiver) for the above listed mining claim(s). The waiver is not properly completed and does not meet the annual filing requirements.

In accordance with 43 Code of Federal Regulations (CFR) 3835.10, the name, address, and original signatures of all owners of the mining claim must be included on the waiver form. Please correct the discrepancy as noted below:

- 1. The waiver is signed by an agent; however, the agent signed the owners name and not his own. If an agent signs, he should sign his own name, print his name and identify himself as signing on behalf of an owner.
- 2. No Power of Attorney was provided giving the agent authority to sign on behalf of Lou Olsen.

In order to correct the defect in the waiver, per 43 CFR 3835.93, you must provide this office with the requested information within 60 days of your receipt of this notice. If you are unable to provide this information, you have the option of paying the annual maintenance fee of \$155 per claim (\$155 per 20 acres for placer claims larger than 20 acres). If we do not receive the requested corrections within the 60 day time frame, the claim(s) will be declared forfeited and closed.

Please include your AMC serial number on all correspondence. If additional information is required, please contact RéAnn Myers at 602-417-9413.

Sincerely,

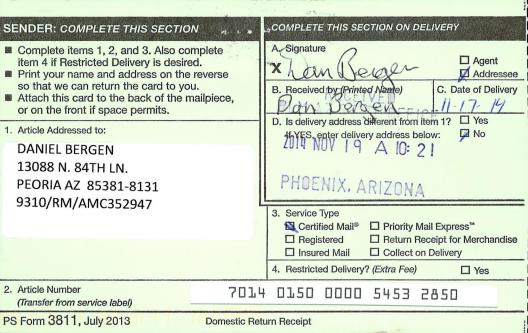
Rebecca Heick

Acting Deputy State Director Lands and Minerals Division

Robecca Heick

2 Enclosures:

- 1 Copy of submitted waiver
- 2 Additional Owners



AZ 852 17 NOV 14



First-Class Mail Postage & Fees Paid USPS Permit No. G-10

• Sender: Please print your name, address, and ZIP+4® in this box•

J.S. Department of the Interior
Bureau Of Land Management
Arizona State Office
One North Central Avenue
Phoenix, AZ 85004-4427

րինիրենանիրդության այնության արևորդինին այնության այնության այնության այնության այնության այնության այնության այ





BUREAU OF LAND MANAGEMENT Arizona State Office One North Central Avenue, Suite 800 Phoenix, Arizona 85004-4427 www.blm.gov/az/

NOV 0 4 2014

In Reply Refer To: 3800 (9310) RM AMC352947

CERTIFIED MAIL – RETURN RECEIPT REQUESTED 7014 0150 0000 5453 2850

NOTICE

DANIEL BERGEN 13088 N. 84TH LN. PEORIA, AZ 85381-8131

BULL CHIP, BUTT UGLY AMC352947, AMC352948

Maintenance Fee Waiver Held for Rejection

This office received the Maintenance Fee Waiver Certification (waiver) for the above listed mining claim(s). The waiver is not properly completed and does not meet the annual filing requirements.

In accordance with 43 Code of Federal Regulations (CFR) 3835.10, the name, address, and original signatures of all owners of the mining claim must be included on the waiver form. Please correct the discrepancy as noted below:

- 1. The waiver is signed by an agent; however, the agent signed the owners name and not his own. If an agent signs, he should sign his own name, print his name and identify himself as signing on behalf of an owner.
- 2. No Power of Attorney was provided giving the agent authority to sign on behalf of Lou Olsen.

In order to correct the defect in the waiver, per 43 CFR 3835.93, you must provide this office with the requested information within 60 days of your receipt of this notice. If you are unable to provide this information, you have the option of paying the annual maintenance fee of \$155 per claim (\$155 per 20 acres for placer claims larger than 20 acres). If we do not receive the requested corrections within the 60 day time frame, the claim(s) will be declared forfeited and closed.

Please include your AMC serial number on all correspondence. If additional information is required, please contact RéAnn Myers at 602-417-9413.

Sincerely,

Rebecca Heick

Acting Deputy State Director Lands and Minerals Division

Robecca Heick

2 Enclosures:

- 1 Copy of submitted waiver
- 2 Additional Owners

SENDER: COMPLETE THIS SECTION	COMPLETE THIS SECTION ON DELIVERY		
 Complete items 1, 2, and 3. Also complete item 4 if Restricted Delivery is desired. Print your name and address on the reverse so that we can return the card to you. Attach this card to the back of the mailpiece, or on the front if space permits. 	A. Stgnature Agent Addressee B. Received by (Printed Name) C. Date of Delivery 11-15-14		
1. Article Addressed to:	D. Is delivery address different from item 1? 2011 YES, enter delivery address below: No 3: 9		
JAMES KASARSKIS 3325 E. GRAND CANYON DR. CHANDLER AZ 85249-3445	PHOENIX, ARIZONA		
9310/RM/AMC352947	3. Service Type ☐ Certified Mail® ☐ Priority Mail Express™ ☐ Registered ☐ Return Receipt for Merchandise ☐ Insured Mail ☐ Collect on Delivery		
	4. Restricted Delivery? (Extra Fee) ☐ Yes		
2. Article Number 7014 0150 0000 5453 2874			
PS Form 3811, July 2013 Domestic Return Receipt			

AZ 852 15 NOV 14



First-Class Mail Postage & Fees Paid USPS Permit No. G-10

• Sender: Please print your name, address, and ZIP+4® in this box•

U.S. Department of the Interior Bureau Of Land Management Arizona State Office One North Central Avenue Phoenix, AZ 85004-4427





BUREAU OF LAND MANAGEMENT
Arizona State Office
One North Central Avenue, Suite 800
Phoenix, Arizona 85004-4427
www.blm.gov/az/

In Reply Refer To: 3800 (9310) RM AMC352947

CERTIFIED MAIL – RETURN RECEIPT REQUESTED 7014 0150 0000 5453 2874

NOTICE

JAMES KASARSKIS 3325 E. GRAND CANYON DR. CHANDLER, AZ 85249-3445

BULL CHIP, BUTT UGLY AMC352947, AMC352948

Maintenance Fee Waiver Held for Rejection

This office received the Maintenance Fee Waiver Certification (waiver) for the above listed mining claim(s). The waiver is not properly completed and does not meet the annual filing requirements.

In accordance with 43 Code of Federal Regulations (CFR) 3835.10, the name, address, and original signatures of all owners of the mining claim must be included on the waiver form. Please correct the discrepancy as noted below:

- 1. The waiver is signed by an agent; however, the agent signed the owners name and not his own. If an agent signs, he should sign his own name, print his name and identify himself as signing on behalf of an owner.
- 2. No Power of Attorney was provided giving the agent authority to sign on behalf of Lou Olsen.

In order to correct the defect in the waiver, per 43 CFR 3835.93, you must provide this office with the requested information within 60 days of your receipt of this notice. If you are unable to provide this information, you have the option of paying the annual maintenance fee of \$155 per claim (\$155 per 20 acres for placer claims larger than 20 acres). If we do not receive the requested corrections within the 60 day time frame, the claim(s) will be declared forfeited and closed.

V 4

Please include your AMC serial number on all correspondence. If additional information is required, please contact RéAnn Myers at 602-417-9413.

Sincerely,

Rebecca Heick

Acting Deputy State Director Lands and Minerals Division

Robecca Heick

2 Enclosures:

- 1 Copy of submitted waiver
- 2 Additional Owners

SENDER: COMPLETE THIS SECTION	COMPLETE THIS SECTION ON DELIVERY		
 Complete items 1, 2, and 3. Also complete item 4 if Restricted Delivery is desired. Print your name and address on the reverse so that we can return the card to you. Attach this card to the back of the mailpiece, or on the front if space permits. 	A. Signature A. Signature A. Signature A. Signature A. Signature A. Address B. Received by (<i>Rrinted Name</i>) C. Date of Delivery address different from item 12 D. Is delivery address different from item 12 Yes		
Article Addressed to:	If YES, enter delivery address below:		
LOU OLSON	2014 NOV 14 P 3: 36		
1634 W. WAHALLA LN.			
PHOENIX AZ 85027-4243	PHOENIX, ARIZONA		
9310/RM/AMC352947	Lo. Consider Time		
	3. Service Type ☐ Certified Mail® ☐ Priority Mail Express™ ☐ Registered ☐ Return Receipt for Merchandise ☐ Insured Mail ☐ Collect on Delivery		
	4. Restricted Delivery? (Extra Fee) ☐ Yes		
2. Article Number (Transfer from service label) 7014 015	0 0000 5453 3185		
PS Form 3811, July 2013 Domestic Retu	urn Receipt		

10 MOV 114



First-Class Mail Postage & Fees Paid USPS Permit No. G-10

Sender: Please print your name, address, and ZIP+4® in this box
 U.S. Department of the Interior
 Bureau Of Land Management
 Arizona State Office
 One North Central Avenue
 Phoenix, AZ 85004-4427

442700





BUREAU OF LAND MANAGEMENT Arizona State Office One North Central Avenue, Suite 800 Phoenix, Arizona 85004-4427 www.blm.gov/az/

In Reply Refer To: 3800 (9310) RM AMC352947

CERTIFIED MAIL – RETURN RECEIPT REQUESTED 7014 0150 0000 5453 3185

NOTICE

LOU OLSON 1634 W. WAHALLA LN. PHOENIX, AZ 85027-4243

BULL CHIP, BUTT UGLY AMC352947, AMC352948

Maintenance Fee Waiver Held for Rejection

This office received the Maintenance Fee Waiver Certification (waiver) for the above listed mining claim(s). The waiver is not properly completed and does not meet the annual filing requirements.

In accordance with 43 Code of Federal Regulations (CFR) 3835.10, the name, address, and original signatures of all owners of the mining claim must be included on the waiver form. Please correct the discrepancy as noted below:

- 1. The waiver is signed by an agent; however, the agent signed the owners name and not his own. If an agent signs, he should sign his own name, print his name and identify himself as signing on behalf of an owner.
- 2. No Power of Attorney was provided giving the agent authority to sign on behalf of Lou Olsen.

In order to correct the defect in the waiver, per 43 CFR 3835.93, you must provide this office with the requested information within 60 days of your receipt of this notice. If you are unable to provide this information, you have the option of paying the annual maintenance fee of \$155 per claim (\$155 per 20 acres for placer claims larger than 20 acres). If we do not receive the requested corrections within the 60 day time frame, the claim(s) will be declared forfeited and closed.

Please include your AMC serial number on all correspondence. If additional information is required, please contact RéAnn Myers at 602-417-9413.

Sincerely,

Rebecca Heick

Acting Deputy State Director Lands and Minerals Division

Robecca Heick

2 Enclosures:

- 1 Copy of submitted waiver
- 2 Additional Owners



First-Class Mail Postage & Fees Paid USPS Permit No. G-10

Print your name, address, and ZIP Code in this box

BUREAU OF LAND MANAGEMENT ARIZONA STATE OFFICE 222 NORTH CENTRAL AVENUE PHOENIX, AZ 85004-2203



1/12/2000, W. shooting

OFFICIAL COPIES /CF/ /SD READ/ /GROUP/ /SECTION/ /AUTHOR/

3800(952.3) DDM A MC 352947

JATE OF THE

CERTIFIED MAIL RETURN RECEIPT REQUESTED

DECISION

Daniel G. Bergen
Linda K. Bergen
E. Placer Mining Claim
AMC 352947 Blue Chip

Lauren Carter

James Kasarskis : Gary Newman :

13088 N. 84th Lane : Peoria, AZ 85381 :

Notice of Mining Claim Location Filing Held For Rejection

Pursuant to the requirements of the Federal Land Policy and Management Act of 1976, 43 U.S.C. 1744 and the implementing regulations in 43 Code of Federal Regulations (CFR) 3833.1-2, a notice of location for the above listed claim was filed for recording in the Arizona State Office of the Bureau of Land Management (BLM) on December 9, 1999.

The Placer mining claim AMC 352947 Blue Chip, contains excess acreage. The location notice describes the claim as 5280 feet long and 1980 feet wide. This description describes a total of 240 acres which exceeds the allowable amount. A copy of the location notice and regulations are enclosed for reference.

The General Mining Laws and regulations found in 43 CFR 3842.1-2(c) states that no location of a placer claim shall include more than 20 acres for each individual claimant. However, an association of two locators may locate 40 acres; three may locate 60 acres and so on. The maximum area that may be embraced by a single placer claim is 160 acres and such a claim must be located by an association of at least eight person. Corporations count as an individual claimant and are limited to 20 acre claims unless associated with other claimants.

To protect your rights, an amendment must be filed eliminating the excess acreage. The amendment for the above listed claim must be received in this office within 30 days of receipt of this decision, or the claim will be declared Null and Void. Amendments to previously recorded notices of location shall be accompanied by a non-refundable service charge of \$5 per claim. It is suggested that amendments also be recorded with the County Recorder's Office.

If additional assistance is needed, please call Dorie Morrison (602) 417-9355.

/s/ Ivy J. Garcia

Ivy J. Garcia Supervisor, Lands and Minerals Operations

Enclosures

DDMORRISON:snb:01/14/00:AMC352947

•

SENDER: COMPLETE THIS SECTION	1000	COMPLETE THIS SECTION ON DELI	VERY
 Complete items 1, 2, and 3. Also complete item 4 if Restricted Delivery is desired. Print your name and address on the reversor that we can return the card to you. Attach this card to the back of the mailprior on the front if space permits. 	erse	A. Signature X Soy Newman B. Received by (Printed Name)	☐ Agent☐ Addressee C. Date of Delivery
1. Article Addressed to:		D. Is delivery address different from iten If YES, enter delivery address below	person
Albuquerque, NM 87 11-4920 AMC352947 (RE)		3. Service Type ☐ Certified Mail ☐ Express Mai ☐ Registered ☐ Return Rece ☐ Insured Mail ☐ C.O.D.	I hipt for Merchandise
		4. Restricted Delivery? (Extra Fee)	☐ Yes
Article Number (Transfer from service label)	7012 S	510 0000 8F12 1218	3
PS Form 3811, February 2004 D	omestic Retu	ırn Receipt	102595-02-M-1540



First-Class Mail Postage & Fees Paid USPS Permit No. G-10

Sender: Please print your name, address, and ZIP+4 in this box

U.S. DEPARTMENT OF THE INTERIOR BUREAU OF LAND MANAGEMENT ARIZONA STATE OFFICE ONE NORTH CENTRAL AVENUE, SUITE 800 PHOENIX, AZ 85004-4427



BUREAU OF LAND MANAGEMENT

Arizona State Office One North Central Avenue, Suite 800 Phoenix, Arizona 85004-4427 www.blm.gov/az/



December 18, 2012

In Reply Refer To: 3800 (9310) RE AMC352947

CERTIFIED MAIL – RETURN RECEIPT REQUESTED 7012 2210 0000 8675 1578

NOTICE

Gary Newman 10124 Chapala Ct Albuquerque, NM 87111-4920

Bull Chip AMC352947

Butt Ugly AMC352948

Maintenance Fee Waiver Held for Rejection

This office received the Maintenance Fee Waiver Certification (waiver) for the above listed mining claim(s). The waiver is not properly completed and does not meet the annual filing requirements.

In accordance with 43 Code of Federal Regulations (CFR) 3835.10, the name, address, and original signatures of all owners of the mining claim must be included on the waiver form. Please correct the discrepancy as noted below.

Linda K. Bergen did not sign the document. In the case of the death of a claimant, a copy of the death certificate and a notarized statement from the executor for the deceased stating that they act in the capacity of executor are required. With those documents, the executor may sign the waiver for the deceased in the first year. Prior to the next filing season, a transfer or relinquishment must be filed removing the deceased from the claim.

In order to correct the defect in the waiver, per 43 CFR 3835.93, you must provide this office with the requested information within 60 days of your receipt of this notice. If you are unable to provide this information, you have the option of paying the annual maintenance fee of \$140 per claim. If your claim is a placer claim the annual maintenance fee of \$140 per 20 acres would be orginal filed due. If neither is received within the 60 day time frame, the claim(s) will be declared forfeited

Cured by wave filed 1/3/13 RE 1-3-13

If additional information is required, please contact Rod Ebert at 602-417-9397. Please include your AMC serial number(s) on all correspondence.

Kebecca Heick
Rebecca Heick

Group Administrator

Lands and Minerals

SENDER: SOMPLETE THIS SECTION	COMPLETE THIS SECTION ON DELIVERY	
Complete items 1, 2, and 3. Also complete item 4 in Restricted Delivery is desired. Print your name and address on the reverse so that we can return the card to you. Attach this card to the back of the mailpiece, or on the front if space permits. 1. Article Addressed to: Daniel Bergen, dinda K. Bergen	A. Signature X	
Peoria, AZ 85381-8131 2 2 2 2 2 2 2 2 2 2 2 2 2 2 2 2 2 2	3. Service Type ☐ Certified Mail ☐ Express Mail ☐ Registered ☐ Return Receipt for Merchandise ☐ Insured Mail ☐ C.O.D. 4. Restricted Delivery? (Extra Fee) ☐ Yes	
O Anti-la Niverbau	210 0000 8675 1561	
PS Form 3811, February 2004 Domestic Ret	urn Receipt 102595-02-M-1540	





• Sender: Please print your name, address, and ZIP+4 in this box •

U.S. DEPARTMENT OF THE INTERIOR BUREAU OF LAND MANAGEMENT ARIZONA STATE OFFICE ONE NORTH CENTRAL AVENUE, SUITE 800 PHOENIX. AZ 85004-4427





BUREAU OF LAND MANAGEMENT

Arizona State Office One North Central Avenue, Suite 800 Phoenix, Arizona 85004-4427 www.blm.gov/az/

December 18, 2012

In Reply Refer To: 3800 (9310) RE AMC352947

CERTIFIED MAIL - RETURN RECEIPT REQUESTED 7012 2210 0000 8675 1561

NOTICE

Daniel Bergen 13088 N. 84th Ln Peoria, AZ 85381-8131 Linda K. Bergen

Bull Chip AMC352947

Butt Ugly AMC352948

Maintenance Fee Waiver Held for Rejection

This office received the Maintenance Fee Waiver Certification (waiver) for the above listed mining claim(s). The waiver is not properly completed and does not meet the annual filing requirements.

In accordance with 43 Code of Federal Regulations (CFR) 3835.10, the name, address, and original signatures of all owners of the mining claim must be included on the waiver form. Please correct the discrepancy as noted below.

Linda K. Bergen did not sign the document. In the case of the death of a claimant, a copy of the death certificate and a notarized statement from the executor for the deceased stating that they act in the capacity of executor are required. With those documents, the executor may sign the waiver for the deceased in the first year. Prior to the next filing season, a transfer or relinquishment must be filed removing the deceased from the claim.

In order to correct the defect in the waiver, per 43 CFR 3835.93, you must provide this office with the requested information within 60 days of your receipt of this notice. If you are unable to provide this information, you have the option of paying the annual maintenance fee of \$140 per claim. If your claim is a placer claim the annual maintenance fee of \$140 per 20 acres would be due. If neither is received within the 60 day time frame, the claim(s) will be declared forfeited Original 6-4-12 Files 6-4-12 and closed.

Cured by warrer filed 1.3.13

If additional information is required, please contact Rod Ebert at 602-417-9397. Please include your AMC serial number(s) on all correspondence.

Rebecca Heick

Group Administrator

Lands and Minerals

SENDER: CPLETE THIS S Complete items 1, 2, and 3. / item 4 if Restricted Delivery is Print your name and address so that we can return the car	Also complete s desired. on the reverse d to you.	A. Signature A. Received by ((Printed Name) C. Date of Delivery
Attach this card to the back or or on the front if space permi		12(9/12
1. Article Addressed to:	e _{yn} :	D. Is delivery address different from item 1? If YES, enter delivery address below: No
Lauren Carter 3045 W Palmaire	NIX, ARIZ	
Phoenix, AZ 85051-844	×	3. Service Type
AMC352947 (RE)		☐ Certified Mail ☐ Express Mail ☐ Registered ☐ Return Receipt for Merchandise ☐ Insured Mail ☐ C.O.D.
		4. Restricted Delivery? (Extra Fee) ☐ Yes
Article Number (Transfer from service label)	7012 22	10 0000 8675 1592
PS Form 3811, February 2004	Domestic Re	turn Receipt 102595-02-M-1540

UNITED STATES POSTAL SERVICE



First-Class Mail Postage & Fees Paid USPS Permit No. G-10

Sender: Please print your name, address, and ZIP+4 in this box

U.S. DEPARTMENT OF THE INTERIOR BUREAU OF LAND MANAGEMENT ARIZONA STATE OFFICE ONE NORTH CENTRAL AVENUE, SUITE 800 PHOENIX, AZ 85004-4427



United States Department of the Interior

BUREAU OF LAND MANAGEMENT

Arizona State Office
One North Central Avenue, Suite 800
Phoenix, Arizona 85004-4427
www.blm.gov/az/



December 18, 2012

In Reply Refer To: 3800 (9310) RE AMC352947

CERTIFIED MAIL – RETURN RECEIPT REQUESTED 7012 2210 0000 8675 1592

NOTICE

Lauren Carter 3045 W Palmaire Phoenix, AZ 85051-8443

Bull Chip AMC352947

Butt Ugly AMC352948

Maintenance Fee Waiver Held for Rejection

This office received the Maintenance Fee Waiver Certification (waiver) for the above listed mining claim(s). The waiver is not properly completed and does not meet the annual filing requirements.

In accordance with 43 Code of Federal Regulations (CFR) 3835.10, the name, address, and original signatures of all owners of the mining claim must be included on the waiver form. Please correct the discrepancy as noted below.

Linda K. Bergen did not sign the document. In the case of the death of a claimant, a copy of the death certificate and a notarized statement from the executor for the deceased stating that they act in the capacity of executor are required. With those documents, the executor may sign the waiver for the deceased in the first year. Prior to the next filing season, a transfer or relinquishment must be filed removing the deceased from the claim.

In order to correct the defect in the waiver, per 43 CFR 3835.93, you must provide this office with the requested information within 60 days of your receipt of this notice. If you are unable to provide this information, you have the option of paying the annual maintenance fee of \$140 per claim. If your claim is a placer claim the annual maintenance fee of \$140 per 20 acres would be due. If neither is received within the 60 day time frame, the claim(s) will be declared forfeited and closed.

Filed 1-3-13

DS 1-3-13

Original Alex Original 12

.

If additional information is required, please contact Rod Ebert at 602-417-9397. Please include your AMC serial number(s) on all correspondence.

Kebecca Kleick Rebecca Heick

Group Administrator

Lands and Minerals

SENDER: COMPLETE THIS SECTION	COMPLETE THIS SECTION ON DELIVERY
 Complete items 1, 2, and 3. Also complete item 4 if Restricted Delivery is desired. Print your name and address on the reverse 	A. Signature X ☐ Agent ☐ Addressee
so that we can return the card to you. Attach this card to the back of the mailpiece, or on the front if space permits.	B. Received by (Printed Name) C. Date of Delivery
1. Article Addressed to:	D. Is delivery address different from item 1? ☐ Yes If YES, enter delivery address below: ☐ No
James Kasarskis 2 3325 E Grand Canyon	
3325 E Grand Canyon 2 Chandler, AZ 85249-3445 AMC352947 (RE)	3. Service Type ☐ Certified Mail ☐ Registered ☐ Return Receipt for Merchandise ☐ Insured Mail ☐ C.O.D.
	4. Restricted Delivery? (Extra Fee) ☐ Yes
2. Article Number 7012	2210 0000 8675 1585
PS Form 3811, February 2004 Domestic Ret	urn Receipt 102595-02-M-1540

UNITED STATES POSTAL SERVICE



First-Class Mail Postage & Fees Paid USPS Permit No. G-10

• Sender: Please print your name, address, and ZIP+4 in this box •

U.S. DEPARTMENT OF THE INTERIOR BUREAU OF LAND MANAGEMENT ARIZONA STATE OFFICE ONE NORTH CENTRAL AVENUE, SUITE 800 PHOENIX, AZ 85004-4427



United States Department of the Interior

BUREAU OF LAND MANAGEMENT

Arizona State Office One North Central Avenue, Suite 800 Phoenix, Arizona 85004-4427 www.blm.gov/az/

December 18, 2012

In Reply Refer To: 3800 (9310) RE AMC352947

CERTIFIED MAIL - RETURN RECEIPT REQUESTED 7012 2210 0000 8675 1585

NOTICE

James Kasarskis 3325 E Grand Canyon Chandler, AZ 85249-3445

Bull Chip AMC352947

Butt Ugly AMC352948

Maintenance Fee Waiver Held for Rejection

This office received the Maintenance Fee Waiver Certification (waiver) for the above listed mining claim(s). The waiver is not properly completed and does not meet the annual filing requirements.

In accordance with 43 Code of Federal Regulations (CFR) 3835.10, the name, address, and original signatures of all owners of the mining claim must be included on the waiver form. Please correct the discrepancy as noted below.

Linda K. Bergen did not sign the document. In the case of the death of a claimant, a copy of the death certificate and a notarized statement from the executor for the deceased stating that they act in the capacity of executor are required. With those documents, the executor may sign the waiver for the deceased in the first year. Prior to the next filing season, a transfer or relinquishment must be filed removing the deceased from the claim.

In order to correct the defect in the waiver, per 43 CFR 3835.93, you must provide this office with the requested information within 60 days of your receipt of this notice. If you are unable to provide this information, you have the option of paying the annual maintenance fee of \$140 per claim. If your claim is a placer claim the annual maintenance fee of \$140 per 20 acres would be due. If neither is received within the 60 day time frame, the claim(s) will be declared forfeited and closed.

Cured 69 waiver Ried Original 4.12 1/3/13. RS 1-3-13 Piled 6.4.12

If additional information is required, please contact Rod Ebert at 602-417-9397. Please include your AMC serial number(s) on all correspondence.

Kebecca Kleick Rebecca Heick

Group Administrator

Lands and Minerals

OCT 0 9 2009

In Reply Refer To: 3800 (9330) AB AMC352947

CERTIFIED MAIL – RETURN RECEIPT REQUESTED 7008 2810 0000 6281 4557

NOTICE

BERGEN LINDA K; CARTER LAUREN; KASARSKIS JAMES; NEWMAN GARY

13088 N 84TH LN PEORIA, AZ 85381 This Notice Affects Those Claims Shown in the Block Below.

AMC352947, 352947 BULL CHIP, BUTT-UGLY

Additional Fees Required

Your maintenance fee payment for the 2010 assessment year, in the amount of \$125.00 per claim, for the claims listed above, has been received.

In accordance with 30 U.S.C. 28j(c) and 74 FR 30959-30962 (2009), the maintenance fee for mining claims has increased from \$125.00 per claim to \$140.00 per claim. Insufficient payment of the annual maintenance fee for the 2010 assessment year is a curable defect. Therefore you are required to submit a supplemental payment in the amount of \$15.00 per claim within 30 days of receipt of this notice or your claim(s) will be declared forfeited.

Please include your Arizona Mining Claim (AMC) serial number(s) and claim name(s) when submitting the additional fees. If additional information is required, please contact

Amy Bunda at 602-417-9334.

Patrick Madigan

Group Administrator

Latiet Madigan.

Renewable and Mineral Resources Group

ABunda:lm:100909

NOTICE!!

These documents have been scanned!

Do not place un-scanned documents beneath this notice!

Do not remove this notice from this file!

GPO Jacket No. 560-102 Print Order 61540 Rise Business Services, LLC Job=AZ15 7/11/2019



Box Number= AZ15156



Claim Begin-End: AMC352947-AMC352948

3 Transfers

Document prepared by: Name Address
Address
City/State/Zip
m Deed
010
ol8, between, of 3045 west Palmaise
, State of 14 Z 85051
ntee, of 3045 West Palmain
, State-of A2 85051
ims and transfers all right, title, and interest held
improvements to the Grantee, and his or her heir
143 west Palmire
S45 WEST Palmire State of AZ 85051 TUP RNG SEC 12N IW 5+8 12.2N IW 27+2
13 N 1W 5+8
12.2N IW 27+2
1

LI:II A FI YAM 8105

RECEIVED RECEIVED

Dated: 4-13-2018	
Jaura Cartar	
Executa der Lauren 10	Carles
Signature of Grantor	,
Lauren W Carlee	
Name of Grantor	
	7. A
Signature of Witness #1 Printed Name of	Witness #1
	14.
Signature of Witness #2 Printed Name of	Witness #2
State of Aryona County of Mars On 4-13-2018, the Grantor, Javant	copa
On 4-13- 2018, the Grantor, hoven	Carla Execulação Ja
personally came before me and, being duly sworn, did state and prove that	
in the above document and that he/she signed the above document in my p	presence. Can
all	
Notary Signature	
Notary Public,	
In and for the County of Maricopa State of Arizana	
My commission expires: $62/67/2620$	Seal
Send all tax statements to Grantee.	
	NOVA Quitclaim Deed Pg.2 (07-09)

United States Department of the Interior Bureau of Land Management

Receipt

DIV OF LANDS, MINRLS & ENERGY ONE N CENTRAL AVE PHOENIX, AZ 85004 -4427 Phone: 602-417-9200

No:

4165568

Transaction #: 4279890

Date of Transaction: 05/17/2018

CUSTOMER:

DANIEL G BERGEN

13088 N 84TH LN

PEORIA, AZ 85381-8131 US

LINE #	QTY	DESCRIPTION	REMARKS	UNIT PRICE	TOTAL
1	1.00	LOCATABLE MINERALS / MINING CLAIMS-NOT NEW-UNADJUD,ONE AUTH NO. ONLY / MINING CLAIM MONEY RECEIVED CASES: AMC352947/\$20.00	AMEND: AMC OF TRANFERS ON (2 CLAIMS)	- n/a -	20.00
			TOTA	\L:	\$20.00

PAYMENT INFORMATION					
1	AMOUNT:	20.00	POSTMARKED:	N/A	
	TYPE:	PE: CASH RECEIVED: 05/17			
		BERGEN, DANIEL G 13088 N 84TH LN PEORIA AZ 85381-8131 US			

REMARKS	

This receipt was generated by the automated BLM Collections and Billing System and is a paper representation of a portion of the official electronic record contained therein.

Recording requested by:	Space above reserved for use by Recorder's Office
When recorded, mail to:	Document prepared by:
Name: Daniel Berger	Name
Address: 130 88 N 84 La	Address
City/State/Zip: Porta A2 85	City/State/Zip
Property Tax Parcel/Account Number:	
Q	uitclaim Deed
This Quitclaim Deed is made on Ma	
_	, Grantor, of 3045 west Palmaire
, City of Phoen 14	, State of AZ 85051
and Laura J Carte	gr/, Grantee, of 3045 West Palmaire
, City of Phoen1x	, State of A2 85051
For valuable consideration, the Grantor	hereby quitclaims and transfers all right, title, and interest held by
the Grantor in the following described r	eal estate and improvements to the Grantee, and his or her heirs
and assigns, to have and hold forever, lo	ocated at 3045 west Palmire
, City of Phoenry	, State of <u>AZ 85051</u>
Subject to all easements, rights of way,	protective covenants, and mineral reservations of record, if any.
Taxes for the tax year of she recording of this deed.	nall be prorated between the Grantor and Grantee as of the date of
	80:1 d 91 \\ \\ \\ \\ \\ \\ \\ \\ \\ \\ \\ \\ \\

.... X SIVIE CLETUS RECEINED

Dated: 4-13-2018	
Jamas Carta	
	0
Executa for The	auren 10 Carter
Lange (1) Can	Lec
Name of Grantor	
	la a
	m. A
Signature of Witness #1	Printed Name of Witness #1
na a	m n
Signature of Witness #2	Printed Name of Witness #2
Signature of Witness #2	1 Timed Name of Witness #2
State of Augura Cou	unty of Mariensa ne Grantor, Janus Carla Execulação La
On 4-13-9018, the	ie Grantor, parant Cala Execulofa Le
· · · · · · · · · · · · · · · · · · ·	, did state and prove that he/she is the person described
in the above document and that he/she signed the	above document in my presence.
2///	
	
Notary Signature	
Notary Public,	
In and for the County of Mas Copa	_ State of Arizana WYNN
My commission expires: 62/67/2620	Seal of av pilot
•	
Send all tax statements to Grantee.	
	*NOVA Quitclaim Deed Pg.2 (07-09)
	1,31,11,13
	. 57**



STATE OF ARIZONA
DEPARTMENT OF HEALTH SERVICES - OFFICE OF VITAL RECORDS
CERTIFICATE OF DEATH
State F

1. DECEDENT'S LE	GAL NAME (FIRST, MIDDLE, I	LAST)	2. AKA'S (IF A	NV		ate File NO. 1	02- 2017-034963
			2. ARA 3 (IF A	DAT)			3. DATE OF DEATH
LAUREN WAY					. 1 10		07/28/2017
4. SEX	5. SOCIAL SECURITY NUMBER	6. DATE OF BIRTH	7. AGE	U	NDER 1 YEAR		UNDER 1 DAY
MALE	540-58-8336	09/10/1948	60	8. MONTHS	9. DAYS	10. HOURS	11. MINUTES
12. PLACE OF DEAT			68 OF DEATH - OTHER	TUAN HOODITAL			
INPATIENT [E.R./OUTPATIENT DEAD	ON ARRIVAL NURSI	NG HOME OR LONG T	ERM IT DECIDENCE			
14. FACILITY NAME (O	A STREET ADDRESS IF NOT A FAC	CILITY):	ACILITY		ZIP CODE OR LOCA		Tro services and
· F						TION OF DEATH;	16. COUNTY OF DEATH:
17. BIRTHPLACE (CIT	L THAYDEN VA MEDICA Y AND STATE OR FOREIGN COL	AL CENTER INTRY)	18. MARITAL STA	PHOENIX 8	5012		MARICOPA
KANSAS CITY,			DEATH:	TOS AT TIME OF	ľ		AIDEN NAME IF WIFE)
20. DECEDENT'S US	UAL RESIDENCE STREET ADDR	RESS: 21. CITY AND	MARRIED		LAURA JANI	EJACOBSON	
1					22. STATE	23. ZIP CODE	24. EVER IN THE ARMED FORCES
3045 W PALMA			, MARICOPA	Tan est <u>i</u>	ARIZONA	85051	YES
M NO, NOT SPANISI	H, HISPANIC OR LATINO	26. DECEDENT'S RACE(S):		OTUED AGIAN (ODE		27. IF AMERICAN INDIA SPECIFY UP TO 4	AN OR ALASKA NATIVE.
TYES, MEXICAN, M	EXICAN AMERICAN, CHICANO	BLACK, AFRICAN AND NATIVE HAWAIIAN	MERICAN C	OTHER ASIAN (SPE	CIFY)	PRIMARY OR ENRO	OLLED TRIBE:
TYES, PUERTO RIC		ASIAN INDIAN	П	OTHER PACIFIC ISL	ANDER (SPECIEW	·	2
TYES, CUBAN		CHINESE FILIPINO	•	0111E111 A011 10 101	ANDER (GREGIET)	ADDITIONAL TRIBE	a
YES, OTHER (SPE	ECIFY)	☐ JAPANESE		OTHER (OREGIE)			77/2m
UNKNOWN		☐ GUAMANIAN OR CH ☐ KOREAN	AMORRO L	OTHER (SPECIFY)	The second	ADDITIONAL TRIBE	
28. OCCUPATION:	· · · · · · · · · · · · · · · · · · ·	U VIETNAMESE	, 👸	UNKNOWN		·	2 250
PETTY OFFICE	R THIRD CLASS	☐ SAMOAN ☐ AMERICAN INDIAN C				ADDITIONAL TRIBE	o : : : : : :
29. FATHER'S NAME	(FIRST, MIDDLE, LAST)			AME (FIRST, MIDDI	F & LAST NAME PE	NOR TO FIRST MARR	IAGE)
CLARENCE LO	WELL CARTER	•				ilott TOT III ST MAAIT	Man O
31. INFORMANT'S NA	ME	· · · · · · · · · · · · · · · · · · ·		UCILE DAVIS	'S MAILING ADDRE	<u> </u>	
LAURAJANE O	ADTED						· ·
34. NAME AND ADDR	ESS OF FUNERAL PAGILITY		SPOUSE	3045 W PAI	LMAIRE AVE, P	HOENIX, ARIZO	
I ADVANTAGE F	UNERAL & CREMATION	SERVICES COLONIA	AL COLONIAT	35. FUNERAL D	HECTOR:		36. LICENSE NUMBER:
CHAPEL 4141	N. 191H AVENUE, PHOE	NIX, AZ		-41	MPREIL EIN	ERAL DIRECTO	
37. METHOD(S) OF DI		LOCATION OF 1st DISPOSIT	TION FACILITY:	20 114	ME AND LOCATION	OF 2nd DISPOSITION	R*** F1559
BURIAL	NATIONAL N	MEMORIAL CEMETERY	OF ARIZONA, PHO	DENIX,			
Lather give		MEDICAL CERTIF	CATION SECTION C	NON AUSE OF DEATH P	C VBT-12	The second se	water and the second
IMMEDIATE CAUSE OF DEATH	40. A		- 14 S S S S S S S S S S S S S S S S S S			41. APPROXIMA	ATE INTERVAL:
	BACTERIAL ENDOCAR	DITIS SECONDARY	то			WEEKS	
DUE TO OR AS A CONSEQUENCE OF:	42. B					43. APPROXIMA	TE INTERVAL.
CONSEQUENCE OF.	ENTEROCOCCUS FAE	CALIS		But it is	2	1 .	TIC IIVILITYAL.
DUE TO OR AS A CONSEQUENCE OF:	44. C	O/ ICIO			·	WEEKS 45. APPROXIMA	TE INTERVAL:
CONSEGUENCE OF:	URINARY TRACT INFE	CTION			\$.		ME INTERVAL.
DUE TO OR AS A	46. D	OTION				WEEKS	75 10/75 50/0
CONSEQUENCE OF:	· · · · · · · · · · · · · · · · · · ·			•		47. APPROXIMA	TE INTERVAL:
e de la companya di Alianda	A part typica a same agent of the con-		CAUSE OF DEATH P	ARTIL	A Wall of the later		
48. OTHER SIGNIFICAN IN THE UNDER! YIM	NT CONDITIONS CONTRIBUTING IG CAUSES GIVEN ABOVE:	TO DEATH BUT NOT RESUL	TING	49. INJURY? 50.	INJURY AT WORK?	51. MANNER OF DEA	TH 52. TIME OF DEATH
					0	<u>-</u>	. i
			7.73 Table 1.45	53, WAS AN AUTOPS		NATURAL DEATH 54. WERE AUTOPSY FINDI	NGS AVAILABLE TO
DIABETES MELI	LITUS SECONDARY TO	AGENT ORANGE EX	POSURE	NO		COMPLETE THE CAUS	E OF DEATH?
		CAUSE AND	MANNER OF DEATH	CERTIFICATION	24: 57 - 196 - 19		
Certifying Physician/ knowledge, death oc	Nurse Practitioner/Physician's Ass curred due to the cause(s) and ma	irtant. To the heat of my	55. NAME OF PERS	ON COMPLETING C	AUSE OF DEATH:		56. DATE CERTIFIED:
Medical Examiner/Tr	ibal Law Enforcement Authority - (anier stated. On the basis of examination					ţ
☐ and/or investigation, due to the cause(s) a	ibal Law Enforcement Authority - (in my opinion, death occurred at the common stated)	ne time, date, and place, and	OL FLAFATE	0010101			00/00/0047
57. CERTIFIER'S ADDR			58. NAME OF REGIS	SINGARAJAH.	M.D.		08/02/2017
650 E INDIAN SC	CHOOL RD PHOENIX, AZ	7 95012					59.DATE REGISTERED
Livering	SHOUL NO PHOENIA, AZ	2 85012	I MICHELE CAS	STANEDA-MAR	TINEZ		08/15/2017
					•		

DATE ISSUED: 08/16/2017

10474729



This is a true certification of the facts on file with the Arizona Department of Health Services, Bureau of Vital Records, PHOENIX, ARIZONA. Revised 07/2016

KRYSTAL COLBURN ASSISTANT STATE REGISTRAR



This copy not valid unless prepared on a form displaying the State Seal and impressed with the raised seal of the issuing agency.

INSTRUCTIONS for SPECIAL POWER OF ATTORNEY

A person (Principal) signs a Special Power of Attorney in front of a notary to give a trusted and willing person (Attorney-in-Fact or Agent) power to act in place of the Principal. A Special Power of Attorney identifies a beginning date and an ending date or may be revoked. A Durable Special Power of Attorney continues if you, as Principal are incapacitated or become incompetent, and ends when you die, unless the Principal revokes it. A Special Power of Attorney must be notarized. A Special Power of Attorney is NOT a court order.

STEP 1:

OBTAIN the Special Power of Attorney packet at the Maricopa County Superior Court "forms" website or at one of the Self Service Centers located in the valley.

Downtown Phoenix 101 W. Jefferson St. Phoenix, AZ 85003

Northeast Court Facility 18380 North 40th Street Phoenix, Arizona 85032

Northwest Court Facility 14264 West Tierra Buena Lane Surprise, Arizona 85374

Southeast Court Facility 222 East Javelina Avenue Mesa, Arizona 85210-6201

- Read the Special Power of Attorney FAQs and Instructions
- Choose the Special Power of Attorney that best fits your situation (Regular or Durable)
- Complete the Special Power of Attorney Form

STEP 2:

TAKE the following to a Notary Public. [You may find a Notary at most banks or listed in the Yellow Pages. They usually charge a fee.]

- The Witness
- The original completed Special Power of Attorney Form
- Photo ID for the witness and you

STEP 3:

SIGN the original Special Power of Attorney in front of the Notary and

- Tell the Witness to sign the form in front of the Notary
- Wait for the Notary to notarize the Special Power of Attorney

STEP 4:

MAKE COPIES of the Special Power of Attorney for each person or organization you deal with

- Keep the original for your records
- Give a copy to the Attorney in Fact
- Show the people and organizations the original, and give them the copy

PROEEDA A WEIGHT

2016 MAY 16 P 1:20

©Superior Court of Arizona in Maricopa County ALL RIGHTS RESERVED

PERMED

GNSPOA10f-i-041513

1. CHECK ONE (1) TYPE OF POWER OF ATTORNEY:
Special Power of Attorney (has a beginning and end date) - or-
Durable Special Power of Attorney (ends upon Principal's death or revocation)
2. IDENTIFY the Principal and Attorney-in-Fact:
Lauren Warner Conten 2010 - An Obusine 9-10-110
Lauren Wayne Carter 3045W. Palmare Ave Phys 85051 9-10-48 Principal: Name Address of Residence City, State, Zip Code Date of Birth
Laura Jane Carter 3045 W. Palmaire Ave Phx85051 3-20-42 Agent / Attorney-In-Fact: Name Address of Residence City, State, Zip Code Date of Birth
Agent /Attorney-In-Fact: Name Address of Residence City, State, Zip Code Date of Birth
3. COMPLETE THIS SECTION
Principal, an individual, hereby appoints the above-named Agent/Attorney-in-Fact to act in name and place of Principal perform the following specific matters:
 Scope and extent of powers granted: to exercise the following specific powers:
<u>Sell Any and/OR ALL Real Estate</u>
3045 W. Palmaire Ave Phy AZ 85051
6001 W. Avalon Dr Phx AZ 85033
To do and perform all acts required, necessary or appropriate to be done in and about the premises as fully to a intents and purposes as Principal might of could do if personally present, hereby ratifying all that Attorney-in-Fact shallawfully do or cause to be done by virtue of this Special Power of Attorney. 4. CHECK ONE type of Special Power of Attorney. Then fill in the Sections that apply to you.
<u> </u>
Regular Special Power of Attorney
EFFECTIVE DATE: the time from which this document is operational:
This Special Power of Attorney begins on the above effective date and continues until the expiration date of the continues are continued and continues until the expiration date of the continues are continued as a continue continue continue continue continue continues are continued as a continue cont
 MANNER OF REVOCATION: The Principal may revoke this document in writing at any time before the expiration date, if the specific tasks have been accomplished by the Attorney-in-Fact, for no reason, for cause, or if the Attorney-in-Fact exceeds or violates the scope and authority granted by this document.
Durable Special Power of Attorney
EFFECTIVE DATE: the time from which this document is operational:
 MANNER OF REVOCATION: The Principal may revoke this document in writing at any time before the expiration date, if the specific tasks have been accomplished by the Attorney-in-Fact, for no reason, for cause, or if the Attorney-in-Fact exceeds or violates the scope and authority granted by this document. If the Principal becomes disabled or incapacitated, the Attorney-in-Fact may continue acting as such despite the disability, incapacity or the expiration date.
SHOEDY YEAR WAR IN THE SECOND OF THE SECOND

07:1 d 91-277 9197 Page 1 of 2

DURABLE SPECIAL POWER OF ATTORNEY

PRINCIPAL:		
NAME	PLACE OF RESIDENCE	DATE OF BIRTH
Lauren Wayne Carter	Maricopa County	9-10-48
ATTORNEY-IN-FACT/AGENT:		ı
NAME	PLACE OF RESIDENCE	DATE OF BIRTH
Laura Jane Corter	Mari copa County	3-20-42

Principal hereby constitutes and appoints Attorney-in-Fact to act in the name and place of Principal, and as the true and lawful agent for Principal to perform the following acts:

2018 MAY 115 P 1: 20

Principal gives and grants to Attorney-in-Fact full power and authority to do and perform every act and thing whatsoever requisite, necessary or appropriate to be done in and about the premises as fully to all intents and do or cause to be done by virtue of this Special Power of Attorney.

This Power of Attorney is not affected by subsequent disability or incapacity of the Principal, nor is it affected by how much time has elapsed since its execution.

X Lauren Wagne Contar Signature of Principal

Attorney this 6th day of Oct 2 the undersigned authority that I sign and e	ter the Pr	incipal, sign my name to	this Power of
Attorney this 6 day of 00 day	2015	and, being first duly swor	n. do declare to
A STATE OF STATE OF WHITE IC	lly difect another to sign for a	no that I are a second a second	
i mhanna arbicocca iii dia home	r of Attorney and that I am ei	ghteen years of age or older	of sound mind
and under no constraint or undue influence.			or sound many
	× Lawa		s ure of Principal
of Attorney this	s another to sign for him/her	strument as his/her Power o	f Attorney and
	WILLIESS III ING PARCINGIA SIS		
the Principal is eighteen years of age or older	oi sound mind and under no	Constraint or undue influence	
	C 64	M(Signatu	
STATE OF ARIZONA County of MORICONA) ss.		
Subscribed, swom to and acknowledged before Principal, and subscribed, swom to and the Witness, this 244 day of 00000000000000000000000000000000000	e me by <u>AUREN</u> acknowledged before me	WAYNE CAR by CHARZ A C	TER the
(Notary Seal) OFFICIAL SEAL JOHN M BLAKEY	Signature of Notary Public	JOHN M. BLA	KEY
MOTANY PUBLIC - State of Arizona MARICOPA COUNTY My Comm. Expine October 28, 2016			1 G 91 AVR 1102
			1: 20

DURABLE HEALTH CARE POWER OF ATTORNEY (Last Page)

On this date I reviewed this document with the Principal and discussed any questions regarding the probable medical consequences of the treatment choices provided above. I agree to comply with the provisions of this directive, and I will comply with the health care decisions made by the representative unless a decision violates my conscience. In such case I will promptly disclose my unwillingness to comply and will transfer or try to transfer patient care to another provider who is willing to act in accordance with the representative's direction.

Doctor Name (printed):	
Signature:	
Address:	Date:

United States Department of the Interior Bureau of Land Management

Receipt

DIV OF LANDS, MINRLS & ENERGY ONE N CENTRAL AVE PHOENIX, AZ 85004 -4427 Phone: 602-417-9200

No:

4164822

Transaction #: 4279132

Date of Transaction: 05/16/2018

CUSTOMER:

DANIEL G BERGEN 13088 N 84TH LN

PEORIA,AZ 85381-8131 US

LINE #	QTY	DESCRIPTION	REMARKS	UNIT PRICE	TOTAL
1	11	LOCATABLE MINERALS / MINING CLAIMS-NOT NEW-UNADJUD,ONE AUTH NO. ONLY / MINING CLAIM MONEY RECEIVED CASES: AMC352947/\$40.00	2018 POL & 2019 WAIV & TRF (2)	- n/a -	40.00
			TOTA	AL:	\$40.00

		PAYMENT INFORMATION			
NOTE: I	tems will appear on o	credit card statement as "Bureau of Land	Mgmt CO".		
1	AMOUNT: 40.00 POSTMARKED: N/A				
	TYPE:	CREDIT CARD	RECEIVED:	05/16/2018	
	NAME:	BERGEN, DANIEL G 13088 N 84TH LN PEORIA AZ 85381-8131 US			
- 1 - 3	CARD NO:	XXXXXXXXXXXX8402	AUTH CODE:	016792	
	NAME ON CARD:				
	SIGNATURE:				

REMARKS	

This receipt was generated by the automated BLM Collections and Billing System and is a paper representation of a portion of the official electronic record contained therein.

398 entered on Ame 352947 & Ame 352948, TRANSFER NOT PROXESSED.

Recording requested by:	Space above reserved for use by Recorder's (
When recorded, mail to:	Document prepared by:
Name: Daniel Bergen	Name
Address: 13088 N 84 Lane	Address
City/State/Zip: Peoria A2 85381	City/State/Zip
Property Tax Parcel/Account Number:	
A 4- 1	A 170 H
Quitcla	im Deed
TI	27 222
This Quitclaim Deed is made on Novemb	er 21, 2012, be
Linda K Bergen, Gran	ntor, of 13088 N 84 Lane
City of Peorla	, State of AZ
and Lou Olsen, o	Grantee, of 1634 W Wahallo
, City of Phoenix	, State of
For valuable consideration, the Grantor hereby quit	claims and transfers all right, title, and interest
the Grantor in the following described real estate and assigns, to have and hold forever, located at, City ofPboenly	nd improvements to the Grantee, and his or her
the Grantor in the following described real estate and assigns, to have and hold forever, located at, City ofPboentx AMC 352947	nd improvements to the Grantee, and his or her 1634 Wahalla, State of AZ
the Grantor in the following described real estate and assigns, to have and hold forever, located at, City ofPboenly	nd improvements to the Grantee, and his or her 1634 Wahalla, State of AZ
the Grantor in the following described real estate and assigns, to have and hold forever, located at, City of _Pboentx AMC 352947 Section 8 Range	Id 34 W Wahalla , State of AZ Township 12
the Grantor in the following described real estate and assigns, to have and hold forever, located at	nd improvements to the Grantee, and his or her 1634 Wahalla , State of AZ TOWNShip 12 ovenants, and mineral reservations of record, if
the Grantor in the following described real estate and assigns, to have and hold forever, located at, City of _Pboentx AMC 352947 Section 8 Range	nd improvements to the Grantee, and his or her 1634 Wahalla , State of AZ TOWNShip 12 ovenants, and mineral reservations of record, if
the Grantor in the following described real estate and assigns, to have and hold forever, located at	nd improvements to the Grantee, and his or her 1634 Wahalla , State of AZ TOWNShip 12 ovenants, and mineral reservations of record, if the detection and Grantee as of the content of
the Grantor in the following described real estate and assigns, to have and hold forever, located at	nd improvements to the Grantee, and his or her 1634 Wahalla , State of AZ TOWNShip 12 ovenants, and mineral reservations of record, if the detection and Grantee as of the content of
the Grantor in the following described real estate and assigns, to have and hold forever, located at	nd improvements to the Grantee, and his or her 1634 Wahalla , State of AZ TOWNShip 12 ovenants, and mineral reservations of record, if the detection and Grantee as of the content of
the Grantor in the following described real estate and assigns, to have and hold forever, located at	nd improvements to the Grantee, and his or her 1634 Wahalla , State of AZ TOWNShip 12 ovenants, and mineral reservations of record, if the detection and Grantee as of the content of

	E f I	83	15.24 15.24
Dated: $2 - 13 - 2013$		3 /	
Dated: 2-13-2013 Daniel Bergen Executor For Linda K Bergen Signature of Grantor	ARZONA	A II: 51	95
Executor For Linda K Bergen Signature of Grantor		Ē	ří
Linda K Bergen Name of Grantor		ı.	
NA NA			
Signature of Witness #1 Printed Name of Witness #1	•		
W/A			
Signature of Witness #2 Printed Name of Witness #2		-	
State of Arizona County of Mariona On February 13, 2013, the Grantor, oxer to find the first of the county of Mariona Co	da K	lers	 PN 2
personally came before me and, being duly sworn, did state and prove that he/she is the	he pers	on desc	ribed
NOTARY PUB MARICOP	'A COUN	IZONA (
Notary Signature My Commission Sept. 2	ssion Expi	res	
Notary Public,			
In and for the County of Markopa State of Allana			
My commission expires: Sept 24, 2013	Seal		

Send all tax statements to Grantee.

Recording requested by:	0 1	
When recorded, mail to:	Space above reserved for u	se by Recorder's Office
Name: Doniel Bergen	Document prepared by:	
Address: 13088 N 84 Lane	Name	
City/State/Zip: Peorla AZ 85381	AddressCity/State/Zip	
Property Tax Parcel/Account Number:		
		A REG
Quitclai	m Deed	DOFFICE 38
This Quitclaim Deed is made on Novembe	r 27-2012	h-4
Linda M Bergen Granton	of 13000 NO	, between
City of Peorla	State of A 7	TLane
Gran	itee of 1/- 311 14	1 1.1 1 //
, City of Phoen (X	State of 17	
	, State 01	85027.
For valuable consideration, the Grantor hereby quitclai	ms and transfers all wight titl	
and Grantof III the following described real estate and is	mmerican and d	
and assigns, to have and hold forever, located at	211 1.1 1.1.1	and his or her heirs
, City of Phoenix	State of A7	
AMC 352948 BUTT UGLY	, state of	85027:
Section 22+28 Range) T ;	
Section 27428 Range 14 Am C352948 Bull thip	Townshi	P 12/2/
Section 8 Range IW Subject to all easements, rights of way, protective coven	Township 1	ZN
Taxes for the tax year of shall be prorated by	estrucer the Great reservation	as of record, if any.
recording of this deed.	Getween the Grantor and Gran	ntee as of the date of
+	Bull Chip *NOVA	Duitclaim Dood Br. 1 (07.00)
	2000	107-09)
	2 CD not f 1) 2 claims but Butt Voly wa	ouls i Amort
Chaire warm	But Walu wa	s processed
	(2.7.)	

4.

1-10-2012	
Dated: 1-10-2012 Daniel Bergen Executor For Linda K	
Executor For Linda K	Bergen = =
Cignature of Cirantor	£ " ' ' ' - ' ' ' ' ' ' ' ' ' ' ' ' ' ' '
Linda K Bergen	
Name of Grantor	A B OFF
	N/A B W G
Signature of Witness #1	l Name of Witness #1
N/A Printer	d Name of Witness #2
Signature of Witness #2	
State of Auzona County of, the Grantor,	Maricop of Daniel Beyer executed for Beige
On 1/10/2015	d prove that he/she is the person described
personally came before me and, being duty sworth, and in the above document and that he/she signed the above document and the above d	nent in my presence.
socency.	Christlan Dillard Notary Public
Notary Signature	Maricopa County, Arizona My Comm. Expires 03-07-15
Notary Public,	Au 200 9
Notary Public, In and for the County of Matico pa State of My commission expires: 05 07 17015	Seal
My commission orpicos	
Send all tax statements to Grantee.	★NOVA Quitclaim Deed Pg.2 (07-09)

United States Department of the Interior Bureau of Land Management

Receipt

LANDS/RECREATION & PLANNING ONE N CENTRAL AVE PHOENIX, AZ 85004 -2203 Phone: 602-417-9200

No:

2696342

Transaction #: 2778133

Date of Transaction: 11/27/2012

CUSTOMER:

DANIEL G BERGEN 13088 N 84TH LN

PEORIA, AZ 85381-8131 US

LINE #	QTY	DESCRIPTION	REMARKS	UNIT PRICE	TOTAL
1	1.00	LOCATABLE MINERALS / MINING CLAIMS-NOT NEW-UNADJUD,ONE AUTH NO. ONLY / MINING CLAIM MONEY RECEIVED CASES: AMC352947/\$20.00	TRF (2)	- n/a -	20.00
			ТОТА	L:	\$20.00

	PAYMENT INFORMATION				
1	AMOUNT:	20.00	POSTMARKED:	N/A	
	TYPE:	CASH	RECEIVED:	11/27/2012	
		BERGEN, DANIEL G 13088 N 84TH LN PEORIA AZ 85381-8131 US			

REMARKS	

This receipt was generated by the automated BLM Collections and Billing System and is a paper representation of a portion of the official electronic record contained therein.

NOTICE!!

These documents have been scanned!

Do not place un-scanned documents beneath this notice! Do not remove this notice from this file!

> GPO Jacket No. 560-102 Print Order 61540 Rise Business Services, LLC Job=AZ15 7/11/2019



Box Number = AZ15156



Claim Begin-End: AMC352947-AMC352948

4 Annual Filings

Form 3830-2 (January 2017)

UNITED STATES DEPARTMENT OF THE INTERIOR BUREAU OF LAND MANAGEMENT

MAINTENANCE FEE WAIVER CERTIFICATION

FORM APPROVED OMB NO. 1004-0114 Expires: January 31, 2020

SEE INSTRUCTIONS ON PAGE 2

This small miner waiver is filed for the assessment year beginning on September 1, 2019 and ending on September 1, 2010

The undersigned and all related parties owned ten or fewer mining claims, mill, or tunnel sites located and maintained on Federal lands in the United States of America on September 1, 2019.

The undersigned have performed the assessment work required by law for each mining claim listed prior to filing this waiver and understand that by filing this form, the undersigned must file an affidavit of assessment work with the Bureau of Land Management (BLM) by the December 30th following the filing of this waiver.

4. The undersigned understand that if the assessment work obligation has not yet come due under 30 U.S.C. 28 (for those claims in their first assessment year only), a notice of intent to hold reciting this condition must be recorded by the December 30th following the filing of this waiver.

The undersigned understand that mill and tunnel sites may also be listed on this waiver and be waived from payment of the maintenance fee, and that a notice of intent to hold for these sites is required to be filed with the BLM by the December 30th following the filing of this waiver.

The undersigned understand and acknowledge that pursuant to 43 U.S.C. 1212 and 18 U.S.C. 1001, the filing or recording of a false, fictitious, or fraudulent document with the BLM may result in a fine of up to \$250,000, a prison term not to exceed five years, or both.

7. The mining claims, mill or tunnel sites for which this waiver from payment	t of the maintenance fees is reque	ested are:		
CLAIM OR SITE NAME		BLM RECORDA	ΓΙΟΝ SERIA	L NUMBER
1. Bull Chip	V 3	52947		
2. Butt ugly	3	52948		
3.				
4.				
5.		.1		
6.		-	21	-3
7.		=	_ =	3
8.		Ī	9 APR	RE
).			× -	STX
10.			> 7	ATE AND A
The owner(s) (claimants) of the above mining claims and sites are:			7	00
the owner(s) (crammans) of the above mining crams and sites are.			70NA	FFIC
DANIEL G BERGEN	traniol	A Real	and we	m
(Owner's Name - Please Print)	7000007	(Owner's Signa	iture)	
13088 N 84 LANE	Peoria F	12	AZ	85381
(Owner's Mailing Address)	(City)		(State)	(Zip Code)
	0 5	111		
JAMES E KASARSKIS	James C	Kle		
(Owner's Name - Please Print)	CHARLE	(Owner's Signa		0.00.4
3325 E. GRAND CANYON DR (Owner's Mailing Address)	CHANDLER (City)		A 2 (State)	85249
(Owner's Maning Address)	(City)		(State)	(Zip Code)
LEWIS E. OLSON	Louis &	alson	,	
(Owner's Name - Please Print)		(Owner's Signa	iture)	
1634 W. WAHALLA LN.	PHOEN	IX	AZ.	8502
(Owner's Mailing Address)	(City)		(State)	(Zip Code)
LAURAJCARTER	Laur		erce	
3045 W PALMAIRE Print)	PHX	(Owner's Signa	AZ.	85051
(Owner's Mailing Address)	(City)		(State)	(Zip Code)
Continued on page 2)	0 6 2019			
	An D			
BY:	7 -			1

Gary Newman (Owner's Name - Please Print) 10124 Chapala CT/	Yany Jewman	_	
(Owner's Name - Please Print)	(Owner	r's Signature)	
10124 Chapala CT	Alwaverque	· Wm	87111
(Owner's Mailing Address)	(City)	(State)	(Zip Code)
(Owner's Name - Please Print)	(Owner	r's Signature)	, in the second of the second
(Owner's Mailing Address)	(City)	(State)	(Zip Code)
(Owner's Name - Please Print)	(Owner	r's Signature)	
(Owner's Mailing Address)	(City)	(State)	(Zip Code)
(Owner's Name - Please Print)	(Owner	r's Signature)	
(Owner's Mailing Address)	(City)	(State)	(Zip Code)

INSTRUCTIONS

- 1. This certification is made under the provisions of 43 U.S.C. § 1744 and 30 U.S.C. §28-28k and the regulations thereunder (43 CFR Part 3830).
- 2. The claimant(s) must fill in the dates in paragraph 1 for the beginning and ending of the assessment year for which this waiver is sought.
- 3. The claimant(s) must fill in the date in paragraph 2 for the beginning of the assessment year for which this waiver is sought.
- 4. All claim and site names and BLM serial numbers must be listed for the mining claims, mill sites, and tunnel sites for which the waiver is sought.
- 5. All owners of the mining claims, mill sites, and tunnel sites and their addresses must be given.

false, fictitious or fraudulent statements or representations as to any matter within its jurisdiction.

- 6. This waiver form must be signed by all the claimants or their designated agent, in original form. If an agent is designated, a notarized designation of agent, signed by all of the claimants with proper address given, must be submitted with this waiver.
- 7. This form must be filed no later than September 1st for the upcoming assessment year in the BLM State Office where the mining claims or sites are recorded, or the waiver cannot be granted by the BLM. (Example: To obtain a waiver for the assessment year 2012, which begins on September 1, 2011, you must qualify for and file for a waiver no later than September 1, 2011, in the proper BLM State Office.)
- 8. For all mining claims which require assessment work, you must record an affidavit of labor on or before the December 30th immediately following the filing of this waiver. For all other mining claims or sites waived, you must record a notice of intent to hold on or before the December 30th immediately following the filing of this waiver.
- 9. Mill and tunnel sites may also be listed on this waiver and be waived from payment of the maintenance fee. A notice of intent to hold for these sites is required to be filed by the December 30th following the filing of this waiver.

PHOENIX, ARIZONA

1019 APR 10 A 10: 53

WECEIVED RECEIVED

FOR OFFICIAL USE ONLY

(Form 3830-2, page 2)

DEPARTMENT OF THE INTERIOR BUREAU OF LAND MANAGEMENT

MAINTENANCE FEE WAIVER CERTIFICATION

FORM APPROVED OMB NO. 1004-0114

Expires: January 31, 2020

SEE INSTRUCTIONS ON PAGE 2

This small miner waiver is filed for the assessment year beginning on September 1, 2020 and ending on September 1, 2021

The undersigned and all related parties owned ten or fewer mining claims, mill, or tunnel sites located and maintained on Federal lands in the United States

of America on September 1, 2020.

3. The undersigned have performed the assessment work required by law for each mining claim listed prior to filing this waiver and understand that by filing this form, the undersigned must file an affidavit of assessment work with the Bureau of Land Management (BLM) by the December 30th following the filing of this waiver.

The undersigned understand that if the assessment work obligation has not yet come due under 30 U.S.C. 28 (for those claims in their first assessment year only), a notice of intent to hold reciting this condition must be recorded by the December 30th following the filing of this waiver.

The undersigned understand that mill and tunnel sites may also be listed on this waiver and be waived from payment of the maintenance fee, and that a notice of intent to hold for these sites is required to be filed with the BLM by the December 30th following the filing of this waiver.

The undersigned understand and acknowledge that pursuant to 43 U.S.C. 1212 and 18 U.S.C. 1001, the filing or recording of a false, fictitious, or fraudulent document with the BLM may result in a fine of up to \$250,000, a prison term not to exceed five years, or both.

7. The mining claims, mill or tunnel sites for which this waiver from payment of the maintenance fees is requested are:

CLAIM OR SITE NAME		BLM RECORD	DATION SERIA	AL NUMBER
1. Bull Chip	./	35 294	7	
2. BaTT Ualy	V	35 29 4	8	
3.		. 2		¥
4. ,				
5.				<u> </u>
6.			= =	I
7.			M S	AZ
8.			× 1	SEC
9.			D O	<u> </u>
10.			RIZ P	
The owner(s) (claimants) of the above mining claims and sites are:			PHOENIX, ARIZONA	Ti
Paniel G Bergen (Owner's Name Please Print)	Daniel	Owner's Si	rgen	
13088 IN 84 Lane (Owner's Mailing Address)	Peoria	ity)	AZ (State)	85381 (Zip Code)
James Kasars Kis (Owner's Name - Please Print) 3325 E Grand Canyon Dr (Owner's Mailing Address)	Jemes ; Chandl	(Owner's Signify)	gnature) AZ (State)	85249 (Zip Code)
Lewis E Olson (Owner's Name - Please Print)	Lewi	(Owner's Si	enature)	
1634 W Wahalla Ln (Owner's Mailing Address)	Phoeni		AZ (State)	85027 (Zip Code)
Gary J Newman (Owner's Name - Please Print)	Ding/h	(Owner's Sig	gnature)	
10124 Chapla CTNE (Owner's Mailing Address)	ALbuau		NM (State)	87111 (Zip Code)
(Continued on page 2)				

Laura I CarTer (Owner's Name - Please Print)	Larter S	Cartary vner's Signature)
3045 West Palmaire (Owner's Mailing Address)	Phoenix (City)	A2 8503 (State) (Zip Cod
(Owner's Name - Please Print)	. (Ом	ner's Signature)
(Owner's Mailing Address)	(City)	(State) (Zip Code
(Owner's Name - Please Print)	(Ow	ner's Signature)
(Owner's Mailing Address)	(City)	(State) (Zip Code
(Owner's Name - Please Print)	(Ow	ner's Signature)
(Owner's Mailing Address)	(City)	(State) (Zip Code

INSTRUCTIONS

- 1. This certification is made under the provisions of 43 U.S.C. § 1744 and 30 U.S.C. §28-28k and the regulations thereunder (43 CFR Part 3830).
- 2. The claimant(s) must fill in the dates in paragraph 1 for the beginning and ending of the assessment year for which this waiver is sought.
- 3. The claimant(s) must fill in the date in paragraph 2 for the beginning of the assessment year for which this waiver is sought.
- 4. All claim and site names and BLM serial numbers must be listed for the mining claims, mill sites, and tunnel sites for which the waiver is sought.
- 5. All owners of the mining claims, mill sites, and tunnel sites and their addresses must be given.
- 6. This waiver form must be signed by all the claimants or their designated agent, in original form. If an agent is designated, a notarized designation of agent, signed by all of the claimants with proper address given, must be submitted with this waiver.
- 7. This form must be filed no later than September 1st for the upcoming assessment year in the BLM State Office where the mining claims or sites are recorded, or the waiver cannot be granted by the BLM. (Example: To obtain a waiver for the assessment year 2012, which begins on September 1, 2011, you must qualify for and file for a waiver no later than September 1, 2011, in the proper BLM State Office.)
- 8. For all mining claims which require assessment work, you must record an affidavit of labor on or before the December 30th immediately following the filing of this waiver. For all other mining claims or sites waived, you must record a notice of intent to hold on or before the December 30th immediately following the filing of this waiver.
- 9. Mill and tunnel sites may also be listed on this waiver and be waived from payment of the maintenance fee. A notice of intent to hold for these sites is required to be filed by the December 30th following the filing of this waiver.

PHOENIX, ARIZONA

5050 MYH - d b 15:03

BLM AZ STATE OFFICE

FOR OFFICIAL USE ONLY

		urn ument to:			21	3011
13	aniel (1088 /V Peoria	2 Hergen 94 Lane AZ 85381			>5	299
		is is a change of address.				
AFFID	AVIT OF PERI	FORMANCE OF ANNUAL	WORK			
1. State 2. I (Na	e of Arizona, Co	ounty of Tavapa	ss:	BLM C	2019 APR	PI M A
3. Resi	ide at (Address	0 13088 /V 84	Lane	BLM CDate Stamp	R 10 A 10:	RECEIVED STATE OFF
State 4. Owner	7 Zip 85 n years of age, 1001 pertaining according to the er's name and a	being duly sworn, of and that all of the facts set to the filing of false, fictition be best of my knowledge, interest (If not shown in Items acquainted with the mining of said claim(s). Said con (optional) Mining District	depose and say that I am a t forth in this affidavit, subjects, or fraudulent statement formation and belief. ms 1-3 above).	nprovements we	d States, a	y and at the
	AMC				, Arizona.	,
Line No.	NUMBER	CLAIM/SITE NAME	COUNTY RECORDER DATA (If available)	TWP	RNG	SEC
1	352947	Bull Chip	1-26-2000	12 N	ıω	548
2	352948	BaTT Ugly	9-10-1999	13,2N	IW	27428
3		J	Adaining			
4			1 1 1 1 1 1 1 1 1 1 1 1 1 1 1 1 1 1 1	0 1		

Line No.	AMC NUMBER	CLAIM/SITE NAME	COUNTY RECORDER DATA (If available)	TWP	RNG	SEC
1	352947	Bull Chip	1-26-2000	12 N	ıw	548
2	352948	Batt Ugly	9-10-1999	13,2N	112	27428
3			ASSENTATION ASSESSMENT			7 70
4				Secretary for		
5		,	0 4 000 0 000 0 009 0 009 0 009			
6		4-4-4-2				

See ATTachmenT

Form: MCF108 Revised July 2014 Page 1 of 2



4482532

	Stamp	RECEIVED AZSTATED APRIO A
7		0: 53 0: 53
8		
9		4 4
10		
6. That between the dates starting at 12 o'clock noon on September 1, 20 19 at least \$	cluding the location work.	
7. That the following persons were employed to perform	the work and improvements d	lescribed herein:
Daniel Bergen Gary Newman	James KasarsKIS	Lewise Ocson
2. That the work and improvements performed were:	aned, Staice	a free ap
Trash, fill-in Holes Pick	up Train Train	capp 31 (-s
9. Dated: 4-8-1019 Signature: Dan Bo	1010	
9. Dated: 4 8 - 10 (7 Signature: 1) U.M. LXS SUBSCRIBED AND SWORN TO before me, a Notary F	Public this 8th day of	of April 20 19
SUBSCRIBED AND SWORN TO before the, a Notary T	dollo, tillo	
By: Daniel G Bergen		
Notary Public / MUX////		
My Commission Expires 05 / 15 / 20	21	
My Commission Expires Sureau of Land Management VEGA Arizona State Office www.blrn.gov/az	No. of Claims:	x \$10 =
Bureau of Land Managemen	Check No.:[
Arizona State Office www.blrn.gov/az	Receipt No :	
WWW. BILLIAM STATE OF THE STATE	For BLM Use Only	

BLM Date

This form is available from the Arizona Geo ogical Survey and may be reproduced.

Form: MCF108 Revised July 2014 Page 2 of 2

APR 1 1 2019

United States Department of the Interior Bureau of Land Management

Receipt

DIV OF LANDS, MINRLS & ENERGY ONE N CENTRAL AVE PHOENIX, AZ 85004 -4427

No:

4422532

Phone: 602-417-9200

Transaction #: 4541548

Date of Transaction: 04/10/2019

CUSTOMER:

DANIEL G BERGEN 13088 N 84TH LN

PEORIA,AZ 85381-8131 US

LINE #	QTY	DESCRIPTION	REMARKS	UNIT PRICE	TOTAL
1	1.00	LOCATABLE MINERALS / MINING CLAIMS- NOT NEW-UNADJUD,ONE AUTH NO. ONLY / MINING CLAIM MONEY RECEIVED CASES: AMC352947/\$30.00	POL 2019/2 WAV	- n/a -	30.00
	TOTAL: \$30.00				\$30.00

	PAYMENT INFORMATION						
NOTE: I	NOTE: Items will appear on credit card statement as "Bureau of Land Mgmt CO".						
1	AMOUNT:	30.00	POSTMARKED:	N/A			
	TYPE:	CREDIT CARD	RECEIVED:	04/10/2019			
:	·	BERGEN, DANIEL G 13088 N 84TH LN PEORIA AZ 85381-8131 US	·				
	CARD NO:	XXXXXXXXXXXX8402	AUTH CODE:	010813			
	NAME ON CARD:	DANIEL G BERGEN		•			
	SIGNATURE:						

REMARKS	

This receipt was generated by the automated BLM Collections and Billing System and is a paper representation of a portion of the official electronic record contained therein.

Form 3830-2 (January 2017)

UNITED STATES DEPARTMENT OF THE INTERIOR BUREAU OF LAND MANAGEMENT



Anc 352947

FORM APPROVED OMB NO. 1004-0114 Expires: January 31, 2020

MAINTENANCE FEE WAIVER CERTIFICATION

SEE INSTRUCTIONS ON PAGE 2

1. This small miner waiver is filed for the assessment year beginning on September 1, 2018 and ending on September 1, 2019

2. The undersigned and all related parties owned ten or fewer mining claims, mill, or tunnel sites located and maintained on Federal lands in the United States of America on September 1, 2018.

3. The undersigned have performed the assessment work required by law for each mining claim listed prior to filing this waiver and understand that by filing this form, the undersigned must file an affidavit of assessment work with the Bureau of Land Management (BLM) by the December 30th following the filing of this waiver.

4. The undersigned understand that if the assessment work obligation has not yet come due under 30 U.S.C. 28 (for those claims in their first assessment year only), a notice of intent to hold reciting this condition must be recorded by the December 30th following the filing of this waiver.

5. The undersigned understand that mill and tunnel sites may also be listed on this waiver and be waived from payment of the maintenance fee, and that a notice of intent to hold for these sites is required to be filed with the BLM by the December 30th following the filing of this waiver.

6. The undersigned understand and acknowledge that pursuant to 43 U.S.C. 1212 and 18 U.S.C. 1001, the filing or recording of a false, fictitious, or fraudulent document with the BLM may result in a fine of up to \$250,000, a prison term not to exceed five years, or both.

7. The mining claims, mill or tunnel sites for which this waiver from payment of the maintenance fees is requested are:

CLAIM OR SITE NAME		BLM RECORDA	ΓΙΟΝ SERL	AL NUMBER
1. Bull Chip		352947		
2. Butt Halv		352948		
3.				
4.				
5.				*
6.				
7.				
8.				
9.				
10.				
The owner(s) (claimants) of the above mining claims and sites are:		*		
Daniel G Bergen (Owner's Name - Please Print)	Lanu	Owner's Signa	enger	J
13088 N 84 Lane	Peorla		AZ	85381
(Owner's Mailing Address)	(Cit	y)	(State)	(Zip Code)
LEWIS E. CLSON (Owner's Name - Please Print)	Lewis	E Clso (Owner's Signa	ture)	
1634 W. WAHALLA LN.	PHOENIX		47	85027
(Owner's Mailing Address)	(City	y)	(State)	(Zip Code)
Gary J. Newman (Owner's Name - Please Print)	Dory)	J. Merman		
Owner's Name - Please Print) 10124 CHapala Ct, NE (Owner's Mailing Address)	Albegrer	(Owner's Signa	(State)	8711 (Zip Code)
Break P. Barzyk		7011	(State)	(Zip Code)
(Owner's Name - Please Print)		(Owner's Signat	ure)	
OF The man St	E Man Jo	Feb 3	1	3/11/2
(Owner's Mailing Address)	(City	·)	(State)	(Zip Code)
(Continued on page 2) SEP (7 2018			NN

(Owner's Name - Please Print) 3325 E. Grand Canyon Dr.	Chandlas	er's Signature)	85249
(Owner's Mailing Address)	(City)	(State)	(Zip Code)
Laura J Carter (Owner's Name - Please Print)	Jawas (pun)	r's Signature)	E)
3048 West Pelmaire (Owner's Mailing Address)	Phoen ix (City)	A2 (State)	8505 (Zip Code)
(Owner's Name - Please Print)	(Owne	er's Signature)	
(Owner's Name - Please Print) (Owner's Mailing Address)	(Owne	r's Signature) (State)	(Zip Code)
	(City)		(Zip Code)

INSTRUCTIONS

- 1. This certification is made under the provisions of 43 U.S.C. § 1744 and 30 U.S.C. §28-28k and the regulations thereunder (43 CFR Part 3830).
- 2. The claimant(s) must fill in the dates in paragraph 1 for the beginning and ending of the assessment year for which this waiver is sought.
- 3. The claimant(s) must fill in the date in paragraph 2 for the beginning of the assessment year for which this waiver is sought.
- 4. All claim and site names and BLM serial numbers must be listed for the mining claims, mill sites, and tunnel sites for which the waiver is sought.
- 5. All owners of the mining claims, mill sites, and tunnel sites and their addresses must be given.
- 6. This waiver form must be signed by all the claimants or their designated agent, in original form. If an agent is designated, a notarized designation of agent, signed by all of the claimants with proper address given, must be submitted with this waiver.
- 7. This form must be filed no later than September 1st for the upcoming assessment year in the BLM State Office where the mining claims or sites are recorded, or the waiver cannot be granted by the BLM. (Example: To obtain a waiver for the assessment year 2012, which begins on September 1, 2011, you must qualify for and file for a waiver no later than September 1, 2011, in the proper BLM State Office.)
- 8. For all mining claims which require assessment work, you must record an affidavit of labor on or before the December 30th immediately following the filing of this waiver. For all other mining claims or sites waived, you must record a notice of intent to hold on or before the December 30th immediately following the filing of this waiver.
- 9. Mill and tunnel sites may also be listed on this waiver and be waived from payment of the maintenance fee. A notice of intent to hold for these sites is required to be filed by the December 30th following the filing of this waiver.

ANO ESCENTE OFFICE
ANO ESTATE OFFICE
ANO ESTATE OFFICE
ANO ESTATE OF FICE

WI 	Jan 130	1eh G1	n Document to: 3e ra 94 Lane 85381			3	5294
			is a change of address.				
	lephor mail ac						
_	a.r						
AF	FIDA	VIT OF PERF	ORMANCE OF ANNUAL W	ORK			
			unty of Yavapai	s s:	BLM	5	70 HA
			IRL 6 Bergen		Date Stamp	\$< -	7 E
3.	Reside	e at (Address)	130 88 N 84	Lane		<u> </u>	1 清高
Cit	у(Peorie	County _ <i>M</i> a	iricopa		3	<u>.</u> .
U.S	s.C. 10 rrect a	years of age, 001 pertaining ccording to the	being duly sworn, de and that all of the facts set for to the filing of false, fictitious best of my knowledge, inforduress (If not shown in Items	orth in this affidavit, subj s, or fraudulent stateme rmation and belief.	ect to the provisi	one and no	naltine of 18
5. exp	That I a	am personally of the owner(s	acquainted with the mining of said claim(s). Said conti	claim(s). The work and i guous group of claims, i	mprovements we isted on this doc	ere made by ument, are s	and at the situated in th
			_ (optional) Mining District;	• • • • • • • • • • • • • • • • • • • •	Count	y, Arizona.	
	Line No.	AMC NUMBER	CLAIM/SITE NAME	COUNTY RECORDED DATA (If available)	R TWP	RNG	SEC
	1	352947	Bull Chip	1-26-200	0 12 N	IW	5+8
	2	352948		9-10-199			27+28
	3		3 /				

Line No.	AMC NUMBER	CLAIM/SITE NAME	COUNTY RECORDER DATA (If available)	TWP	RNG	SEC
1	352947	Bull Chip	1-26-2000	12 N	IW	5+8
2	352948		9-10-1999	1212 N	IW	27+28
3		7 /				
4						
5						
6						

Form: MCF108 Revised July 2014 Page 1 of 2

See ATTachment



				 		·
			BLM Date Stamp	PHODE	2018 WAY 16	- 100 - 100
	,			<u> </u>	ָּט ד	S
7				25	34	
8						
9						
10						
Daniel 1 3. That the work	wing persons were employed to Bergen Gary Ne and improvements performed Trees From Raad.	waman J were: Filled	ames Ka 2 IN hole	sarskis s. cer	Lau	
detected	rees From Ragd. Janl Pickel -2018 Signature: han	up Trash	l <u>.</u>			
SUBSCRIBED A	AND SWORN TO before me, a		$\mathcal{O}_{\mathcal{O}}$	ay of <u>M</u> U	2	14
Notary Public	Expires (15 15 20 7		···			
Bureau of Land Arizona State O www.blm.gov/az	Management office	No. of C Check N Receipt I	10.: <u>CASh</u> No.: <u>416</u> 4		= <u>20</u> ZX;	00

VIS VEGA

VANO

TE COUNT

TO COUNT

THE COUN

Form: MCF108 Revised July 2014 Page 2 of 2

This form is available from the Arizona Geological Survey and may be reproduced.

United States Department of the Interior Bureau of Land Management

Receipt

DIV OF LANDS, MINRLS & ENERGY ONE N CENTRAL AVE PHOENIX, AZ 85004 -4427 Phone: 602-417-9200

No:

4164822

Transaction #: 4279132

Date of Transaction: 05/16/2018

CUSTOMER:

DANIEL G BERGEN 13088 N 84TH LN

PEORIA, AZ 85381-8131 US

LINE #	QTY	DESCRIPTION	REMARKS	UNIT PRICE	TOTAL
1	1.00	LOCATABLE MINERALS / MINING CLAIMS-NOT NEW-UNADJUD,ONE AUTH NO. ONLY / MINING CLAIM MONEY RECEIVED CASES: AMC352947/\$40.00	2018 POL & 2019 WAIV & TRF (2)	- n/a -	40.00
			TOTA	AL:	\$40.00

	PAYMENT INFORMATION							
NOTE: It	NOTE: Items will appear on credit card statement as "Bureau of Land Mgmt CO".							
1	AMOUNT:	40.00	POSTMARKED:	N/A				
·	TYPE:	CREDIT CARD	RECEIVED:	05/16/2018				
		BERGEN, DANIEL G 13088 N 84TH LN PEORIA AZ 85381-8131 US						
	CARD NO:	XXXXXXXXXXXX8402	AUTH CODE:	016792				
	NAME ON CARD:	DANIEL BERGEN						
	SIGNATURE:							

This receipt was generated by the automated BLM Collections and Billing System and is a paper representation of a portion of the official electronic record contained therein.

Form 3830-2 (October 2013)

JITED STATES DEPARTMENT OF THE INTERIOR BUREAU OF LAND MANAGEMENT

FORM APPROVED OMB NO. 1004-0114 Expires: October 31, 2016

MAINTENANCE FEE WAIVER CERTIFICATION

SEE INSTRUCTIONS ON PAGE 2

This small miner waiver is filed for the assessment year beginning on September 1, 2013.

The undersigned and all related parties owned ten or fewer mining claims, mill, or tunnel sites located and maintained on Federal lands in the United States

of America on September 1, 2017

The undersigned have performed the assessment work required by law for each mining claim listed prior to filing this waiver and understand that by filing this form, the undersigned must file an affidavit of assessment work with the Bureau of Land Management (BLM) by the December 30th following the filing of this waiver.

The undersigned understand that if the assessment work obligation has not yet come due under 30 U.S.C. 28 (for those claims in their first assessment year only), a notice of intent to hold reciting this condition must be recorded by the December 30th following the filing of this waiver.

The undersigned understand that mill and tunnel sites may also be listed on this waiver and be waived from payment of the maintenance fee, and that a notice of intent to hold for these sites is required to be filed with the BLM by the December 30th following the filing of this waiver.

The undersigned understand and acknowledge that pursuant to 43 U.S.C. 1212 and 18 U.S.C. 1001, the filing or recording of a false, fictitious, or fraudulent document with the BLM may result in a fine of up to \$250,000, a prison term not to exceed five years, or both.

The mining claims, mill or tunnel sites for which this waiver from payment of the maintenance fees is requested are:

CLAIM OR SITE NAME		DATION SERIA	AL NUMBER
1. Bull chip	1352947	7	
2. Butt Uaby	3529 43	8	
3.			
4.			
5.			69
6.		H E	3
7.			D
8.			ZS
9.	ITEREN	• ~	AT
10.	AC483	ARIZ O	
	SEP 0 1 2017	0 5	
The owner(s) (claimants) of the above mining claims and sites are:	13	5 00	FICE
DANIEL GBERGEN /	1 2 2 3	w	1-1
(Owner's Name - Please Print)	(Owner's Si	coen	
12 6 0 0 4 (0 0)		A 7	01/201
(Owner's Mailing Address)	Peorle (City)	(State)	85301
		(State)	(Zip Code)
JAMES E. KASARSKIS V	ams Ekan le		
(Owner's Name - Please Print)	(Owner's Sig	gnature)	
3325 E. GRAND CANYON DR	CHANDLER	A 2	85249
(Owner's Mailing Address)	(City)	(State)	(Zip Code)
LEWIS OLSON	200 COOM		
(Owner's Name - Please Print)	(Owner's Sig	mature)	
1634 W. WAHALLA LW.	PHOCHILL	//artire)	0007
(Owner's Mailing Address)	(City)	(State)	(Zip Code)
CAOL ILELIA A N'I			
COARY NEWMAN	Dary Peuman	. 9.90	
10124 CHAPALA CT NE	ALBUQUER QUE	nature)	87111
(Owner's Mailing Address)	(City)	(State)	(Zip Code)
Continued on page 2)			- V

	A A A	7 .1 -
Lauren W. Carter	Phoenix	At Sor
(Owner's Name - Please Print)	(Owner's	's Signature)
3045 W Palmaire AVE	(City)	$\frac{1}{\text{(State)}} \frac{0.001}{\text{(Zip Code)}}$
(Owner's Mailing Address)	(0.09)	(
(Owner's Name - Please Print)	(Owner)	's Signature)
(Owner's Mailing Address)	(City)	(State) (Zip Code)
(Owner's Name - Please Print)	(Owner)	's Signature)
(Owner's Mailing Address)	(City)	(State) (Zip Code)
(Owner's Name - Please Print)	(Owner	's Signature)
(Owner's Mailing Address)	(City)	(State) (Zip Code)
18 U.S.C. 1001 and 43 U.S.C. 1212 make it a crime for any person knowing false, fictitious or fraudulent statements or representations as to any matter v. INSTR 1. This certification is made under the provisions of 43 U.S.C. § 1744 and 30 2. The claimant(s) must fill in the dates in paragraph 1 for the beginning and 3. The claimant(s) must fill in the date in paragraph 2 for the beginning of the 4. All claim and site names and BLM serial numbers must be listed for the m 5. All owners of the mining claims, mill sites, and tunnel sites and their address agent, signed by all of the claimants with proper address given, must be su agent, signed by all of the claimants with proper address given, must be su 7. This form must be filed no later than September 1st for the upcoming assess recorded, or the waiver cannot be granted by the BLM. (Example: To obtain you must qualify for and file for a waiver no later than September 1, 2011, 8. For all mining claims which require assessment work, you must record an filing of this waiver. For all other mining claims or sites waived, you must following the filing of this waiver. 9. Mill and tunnel sites may also be listed on this waiver and be waived from required to be filed by the December 30th following the filing of this waiver.	UCTIONS U.S.C. §28-28k and the regulations there ending of the assessment year for which the assessment year for which the assessment year for which this waiver is tining claims, mill sites, and tunnel sites freesses must be given. Igent, in original form. If an agent is design in the beautiful with this waiver. In a waiver for the assessment year 2012, in the proper BLM State Office.) In the proper BLM State Office.) In the proper BLM State Office where in a waiver or the assessment year 2012, in the proper BLM State Office.) In the proper BLM State Office.) In the proper BLM State Office.	eunder (43 CFR Part 3830). this waiver is sought. s sought. for which the waiver is sought. gnated, a notarized designation of ere the mining claims or sites are which begins on September 1, 2011, aber 30th immediately following the fore the December 30th immediately
and the second s		

PHOENIX, ARIZONA

7011 FEB 28 P 2: 53

RECEIVED

BLM AZ STATE OFFICE

FOR OFFICIAL USE ONLY

UNITED STATES DEPARTMENT OF THE INTERIOR BUREAU OF LAND MANAGEMENT

MC NATIONWIDE CLAIMANT LISTING September 05, 2017

	AZ	National
Cust	CLAIMAN	Total
BERGEN DANIEL G 13088 N 84TH LN PEORIA, AZ 85381-8131	2	2
CARTER LAUREN 3045 W PALMAIRE AVE PHOENIX, AZ 85051-8443	2	2
KASARSKIS JAMES 3325 E GRAND CANYON DR CHANDLER, AZ 85249-3445	2	2
NEWMAN GARY 10124 CHAPALA CT NE ALBUQUERQUE, NM 87111-4920	2	2
OLSON LEWIS 1634 W WAHALLA LN PHOENIX, AZ 85027-4243	2	2

Dani	el 6 B 88 N 8	n Documpt to: 9			3	5294
		is a change of address.				
						1 1
		unty of Yavapi		BLM	HOEMX	M AZ ST
2. I (Nam	18) Pani	el 6 Berge	n	Date Stamp	AR	ATE (
		13088 N 84		Statip	ENIX, ARIZONA	P 2: 53
City P	eoria	County M	aricopa			W . 141
U.S.C. 10 correct at 4. Owner	years of age, 2001 pertaining coording to the 3s name and a	being duly sworn, do and that all of the facts set to the filling of false, fictition best of my knowledge, info ddress (If not shown in Item acquainted with the mining) of said claim(s). Said conto (optional) Mining District;	torth in this affidavit, subjects, or fraudulent statement ormation and belief. Ins 1-3 above)	nprovements sted on this do	isions and pited States,	benalties of 1 are true and by and at the situated in
Line	AMC NUMBER	CLAIM/SITE NAME	COUNTY RECORDER DATA (If available)	TWE	PRNG	SEC
1 5	352447	Bull Chip	1-26-2000	12 N	iw	548
2	357948	Bull Ugly	9-10-1999	7 - 12.21	1 IW	27+28
3	,	<i>y</i> /				
4						

Form: MCF108 Revised July 2014 Page 1 of 2

See ATTachmenT



				X. ARI	28	
				-	U	
7				OHA OHA	2.5	FIC
8	<i>(*</i>					
9						
10						
a contiguous group of claims for the both the following persons were en Dance Bergen Gary New B. That the work and improvements pricked up Trask From Dated: 2817 Signature:	erformed were: Me	work and improvent Kasarskis Si Tal de Tect	nents describ tephen Ber ed Pan	ed, s	SLui	
SUBSCRIBED AND SWORN TO bef	ore me, a Notary Publ	ic, this	day of <u>FC</u>	orvar	20	1
Notary Public	ergen 20.18			Sylvia Notary ricopa Co Comm. Ex	Public unty, Ari:	
Bureau of Land Management Arizona State Office www.blm.gov/az	C R	o. of Claims: heck No.:	2 x \$1 Init	0 =	30 NIC	7
					evised J	MCF108 fuly 2014 age 2 of 2

This form is available from the Arizona Geological Survey and may be reproduced.

BLM Date Stamp

United States Department of the Interior Bureau of Land Management

Receipt

DIV OF LANDS, MINRLS & ENERGY ONE N CENTRAL AVE PHOENIX, AZ 85004 -4427 Phone: 602-417-9200

No:

3774349

Transaction #: 3880867

Date of Transaction: 02/28/2017

CUSTOMER:

DANIEL G BERGEN 13088 N 84TH LN

PEORIA,AZ 85381-8131 US

LINE #	QTY	DESCRIPTION	REMARKS	UNIT PRICE	TOTAL	
1	1.00	,	POL 2017/2 WAV	- n/a -	20.00	
TOTAL:						

	PAYMENT INFORMATION								
1	AMOUNT:	20.00	POSTMARKED:	N/A					
	TYPE:	CASH	RECEIVED:	02/28/2017					
		BERGEN, DANIEL G 13088 N 84TH LN PEORIA AZ 85381-8131 US							

REMARKS	

This receipt was generated by the automated BLM Collections and Billing System and is a paper representation of a portion of the official electronic record contained therein.

JITED STATES DEPARTMENT OF THE INTERIOR BUREAU OF LAND MANAGEMENT



FORM APPROVED OMB NO. 1004-0114 Expires: October 31, 2016

MAINTENANCE FEE WAIVER CERTIFICATION

SEE INSTRUCTIONS ON PAGE 2

١.	This smal	l miner	waiver	r is filed t	for the	assessment	year	beginning on	September	1.2016	and ending on Septembe	r 1. 2	017
	mt .									,	G Frence	-, 2	

The undersigned and all related parties owned ten or fewer mining claims, mill, or tunnel sites located and maintained on Federal lands in the United States of America on September 1, 2016

The undersigned have performed the assessment work required by law for each mining claim listed prior to filing this waiver and understand that by filing this form, the undersigned must file an affidavit of assessment work with the Bureau of Land Management (BLM) by the December 30th following the filing of this waiver.

The undersigned understand that if the assessment work obligation has not yet come due under 30 U.S.C. 28 (for those claims in their first assessment year only), a notice of intent to hold reciting this condition must be recorded by the December 30th following the filing of this waiver.

The undersigned understand that mill and tunnel sites may also be listed on this waiver and be waived from payment of the maintenance fee, and that a notice of intent to hold for these sites is required to be filed with the BLM by the December 30th following the filing of this waiver.

The undersigned understand and acknowledge that pursuant to 43 U.S.C. 1212 and 18 U.S.C. 1001, the filing or recording of a false, fictitious, or fraudulent document with the BLM may result in a fine of up to \$250,000, a prison term not to exceed five years, or both.

7. The mining claims, mill or tunnel sites for which this waiver from payme	ent of the maintenance fees is requested are:	
CLAIM OR SITE NAME	BLM R	ECORDATION SERIAL NUMBER
1. Ball Chip	1 3529	147
2. RaTT YaLV	3529	48
3.		
4.		
5.		
6.		
7.		
8.		
9.		
10.		
The owner(s) (claimants) of the above mining claims and sites are:		
DANIEL G BERGEN	Daniel D	Bargon.
(Owner's Name - Please Print)	(Ow	ner's Signature)
13088 N 84 Lane	Peoria	AZ 85381
(Owner's Mailing Address)	(City)	(State) (Zip Code)
SARY NEWMAN	Dary Merman	
(Owner's Name - Please Print)	11 D 11 D 11 T D (OW)	ner's Signature)
10124 CHAPALA CT. NE	ALBUQUERQ	GE N/1 8/111
(Owner's Mailing Address)	(City)	(State) (Zip Code)
LEWIS OLSON	Louis all	\searrow
(Owner's Name - Please Print)	(Own	ner's Signature)
1634 W. WAHALLA LN.	MOENIX	AZ. 8502
(Owner's Mailing Address)	(City)	(State) (Zip Code)
LAUREN US. CARTER	Laugen 4/.	Calibe
Owner's Name - Please Print)	(Own	er's Signature)
WIN WILLIAM HILL	3 - 1900 (1X	_ AZ 950hi
(Owner's Mailing Address)	UG 2 9 2016 (City)	(State) (Zip Code)
on page 2)	Un	NW
BV.	VV'	NV

James Kasarskis (Owner's Name - Please Print)	James Kay	er's Signature)	
(Owner's Name - Please Print) 3325 E. Grand Canyon Dr. (Owner's Mailing Address)	Chandler (City)	AZ (State)	85249 (Zip Code)
(Owner's Name - Please Print)	(Owne	er's Signature)	
(Owner's Mailing Address)	(City)	(State)	(Zip Code)
(Owner's Name - Please Print)	(Owne	er's Signature)	
(Owner's Mailing Address)	(City)	(State)	(Zip Code)
(Owner's Name - Please Print)	(Owne	er's Signature)	
(Owner's Mailing Address)	(City)	(State)	(Zip Code)

18 U.S.C. 1001 and 43 U.S.C. 1212 make it a crime for any person knowingly and willfully to make to any department of agency of the Office States any false, fictitious or fraudulent statements or representations as to any matter within its jurisdiction.

INSTRUCTIONS

- 1. This certification is made under the provisions of 43 U.S.C. § 1744 and 30 U.S.C. §28-28k and the regulations thereunder (43 CFR Part 3830).
- 2. The claimant(s) must fill in the dates in paragraph 1 for the beginning and ending of the assessment year for which this waiver is sought.
- 3. The claimant(s) must fill in the date in paragraph 2 for the beginning of the assessment year for which this waiver is sought.
- 4. All claim and site names and BLM serial numbers must be listed for the mining claims, mill sites, and tunnel sites for which the waiver is sought.
- 5. All owners of the mining claims, mill sites, and tunnel sites and their addresses must be given.
- 6. This waiver form must be signed by all the claimants or their designated agent, in original form. If an agent is designated, a notarized designation of agent, signed by all of the claimants with proper address given, must be submitted with this waiver.
- 7. This form must be filed no later than September 1st for the upcoming assessment year in the BLM State Office where the mining claims or sites are recorded, or the waiver cannot be granted by the BLM. (Example: To obtain a waiver for the assessment year 2012, which begins on September 1, 2011, you must qualify for and file for a waiver no later than September 1, 2011, in the proper BLM State Office.)
- 8. For all mining claims which require assessment work, you must record an affidavit of labor on or before the December 30th immediately following the filing of this waiver. For all other mining claims or sites waived, you must record a notice of intent to hold on or before the December 30th immediately following the filing of this waiver.
- 9. Mill and tunnel sites may also be listed on this waiver and be waived from payment of the maintenance fee. A notice of intent to hold for these sites is required to be filed by the December 30th following the filing of this waiver.

FOR OFFICIAL USE ONLY, OH: BY TO HAW GIOZ

Mrs an

When Recorded Return Document to: Oaniel Bergen 13088 N 84 Lane Peoria 122 85381			35294
☐ Check here is this is a change of address.			
Telephone:			
E-mail address:			
AFFIDAVIT OF PERFORMANCE OF ANNUAL WORK			
1. State of Arizona, County of Yavapı ss:	BLM	HAN Z4	5
2.1 (Name) Paniel G Bergen	Date Stamp		
3. Reside at (Address) 13088 N 84 Lane	Sump	RIZONA **	> 0 1 1 1 1 1 1 1 1 1 1 1 1 1 1 1 1 1 1
City <u>Peoria</u> County Maricopa		C	o ří
StateZip being duly sworn, depose and say that I am eighteen years of age, and that all of the facts set forth in this affidavit, sub U.S.C. 1001 pertaining to the filing of false, fictitious, or fraudulent stateme	ject to the pro	visions and po	enalties of 18


correct according to the best of my knowledge, information and belief. 4. Owner's name and address (If not shown in Items 1-3 above). ____

5. That I am personally acquainted with the mining claim(s). The work and improvements were made by and at the expense of the owner(s) of said claim(s). Said contiguous group of claims, listed on this document, are situated in the

_ (optional) Mining District; _____ County, Arizona.

Line No.	AMC NUMBER	CLAIM/SITE NAME	COUNTY RECORDER DATA (If available)	TWP	RNG	SEC
1	352947	Bull Chip	1-26-2600	13 N	IW	5+8
2	352948	BuTT Walv	9-10-1999	12.2N	IW	27+28
3		3 /				
4						
5						
6		•				

Form: MCF108 Revised Jan. 2006 Page 1 of 2



				BLM Date Stamp						
7						C				
8										
9							· ·			
10										
upon sa a contig 7. That Dani 8. That	6. That between the dates starting at 12 o'clock noon on September 1, 20 15 and ending at 12 o'clock noon on September 1, 20 16 at least \$ 400.000 dollars worth of work and improvements were done and performed upon said claim(s) or upon one or more of a contiguous group of claims for the benefit of all, wholly or partly outside of a contiguous group of claims for the benefit of all, not including the location work. 7. That the following persons were employed to perform the work and improvements described herein: Daniel Bergen Gary Newman James Kasarski's Stephen Bergen 8. That the work and improvements performed were: Panel + Sluiced MeTal dectected and Vernoved Eallen Trees from Coad way									
	12-27-1	6 Signature: Danu	ream bed							
			otany Public this	12 nd	day of Mc	100	2016			
By:	By: Daniel Bergen Notary Public My Commission Expires 10-01-2019									
Bureau Arizona	of Land Man a State Office blm.gov	agement	Check No Receipt N For BLM U	ims: .: o.: <u>352</u> (se Only	Init	E	0,00			

Form: MCF108 Revised Jan. 2006 Page 2 of 2

This form is available from the Arizona Department of Mines & Mineral Resources and may be reproduced.

United States Department of the Interior Bureau of Land Management

Receipt

LANDS/RECREATION & PLANNING ONE N CENTRAL AVE PHOENIX, AZ 85004 -2203 Phone: 602-417-9200

No:

3520642

Transaction #: 3622514

Date of Transaction: 03/24/2016

CUSTOMER:

DANIEL G BERGEN 13088 N 84TH LN

PEORIA,AZ 85381-8131 US

LINE #	QTY	DESCRIPTION	REMARKS	UNIT PRICE	TOTAL		
1	1.00	LOCATABLE MINERALS / MINING CLAIMS- NOT NEW-UNADJUD,ONE AUTH NO. ONLY / MINING CLAIM MONEY RECEIVED CASES: AMC352947/\$20.00	2017 WAIV& 2016 POL (2)	- n/a -	20.00		
	TOTAL:						

	PAYMENT INFORMATION									
NOTE: It	NOTE: Items will appear on credit card statement as "Bureau of Land Mgmt CO".									
1	AMOUNT:	20.00 POSTMARKED: N/A								
	TYPE:	CREDIT CARD	RECEIVED:	03/24/2016						
		BERGEN, DANIEL G 13088 N 84TH LN PEORIA AZ 85381-8131 US								
		XXXXXXXXXXXX8402	AUTH CODE:	024549						
	NAME ON CARD:	DANIEL G BERGEN								
	EXPIRES:	11/2018								
	SIGNATURE:									

	DEMADES
	REMARKS
ll .	

This receipt was generated by the automated BLM Collections and Billing System and is a paper representation of a portion of the official electronic record contained therein.

TED STATES Form 3830-2 (October 2013)

DEPARTMENT OF THE INTERIOR BUREAU OF LAND MANAGEMENT

MAINTENANCE FEE WAIVER CERTIFICATION

FORM APPROVED OMB NO. 1004-0114 Expires: October 31, 2016

BLM RECORDATION SERIAL NUMBER

EE INSTRUCTIONS ON PAGE 2	2
---------------------------	---

This small miner waiver is filed for the assessment year beginning on September 1, 2015 and ending on September 1, 2016

2. The undersigned and all related parties owned ten or fewer mining claims, mill, or tunnel sites located and maintained on Federal lands in the United States of America on September 1, 2015

The undersigned have performed the assessment work required by law for each mining claim listed prior to filing this waiver and understand that by filing this form, the undersigned must file an affidavit of assessment work with the Bureau of Land Management (BLM) by the December 30th following the filing of this waiver.

The undersigned understand that if the assessment work obligation has not yet come due under 30 U.S.C. 28 (for those claims in their first assessment year only), a notice of intent to hold reciting this condition must be recorded by the December 30th following the filing of this waiver.

The undersigned understand that mill and tunnel sites may also be listed on this waiver and be waived from payment of the maintenance fee, and that a notice of intent to hold for these sites is required to be filed with the BLM by the December 30th following the filing of this waiver.

The undersigned understand and acknowledge that pursuant to 43 U.S.C. 1212 and 18 U.S.C. 1001, the filing or recording of a false, fictitious, or fraudulent document with the BLM may result in a fine of up to \$250,000, a prison term not to exceed five years, or both.

7. The mining claims, mill or tunnel sites for which this waiver from payment of the maintenance fees is requested are:

CLAIM OR SITE NAME

2.

3.				-
4.			*	
5.				
6.				
7.				
8.				
9.				
10.				
The owner(s) (claimants) of the above mining claims and sites are:			,	
DANIEL G BERGEN (Owner's Name - Please Print)	Daniel	& Berger (Owners Sign		
13088 N 84 Lane (Owner's Mailing Address)	PEORI	ity)	AZ (State)	85381 (Zip Code)
LAUREN W CARTER	- Lee	GOUN, (Owner's Sign	perte	2
3045 W. Palmaire Ave (Owner's Mailing Address)	Phoen	(Owner's sign	(State)	(Zip Code)
LEWIS OLSON	Lui	Oser		
(Owner's Name - Please Print)	0:1	(Owner's Sign	,	00-
(Owner's Mailing Address)	PHOENIX	ity)	AZ_{-} (State)	85027 (Zip Code)
GARY NEWMAN	Dary 1	levan	(State)	(21p Code)
Over's Name - Please Print)	ALBUC	Owner's Sign	ature)	87111
(Owner's Mailing Address)	(Ci	ty)	(State)	(Zip Code)
(Continued on page 2) BY:	6 31 2015 Pur	1, 1		NW V

ÍAMES E. KASARSKIS	Jemos E. Kasaiskie (Owner's Signature)			
(Owner's Name - Please Print)	(Own	_		
(Owner's Mailing Address)	CHANDLER (City)	(State)	(Zip Code)	
(Owner's Name - Please Print)	(Owi	ner's Signature)		
(Owner's Mailing Address)	(City)	(State)	(Zip Code)	
(Owner's Name - Please Print)	(Own	ner's Signature)		
(Owner's Mailing Address)	(City)	(State)	(Zip Code	
(Owner's Name - Please Print)	(Own	ner's Signature)		
(Owner's Mailing Address)	(City)	(State)	(Zip Code	

INSTRUCTIONS

- 1. This certification is made under the provisions of 43 U.S.C. § 1744 and 30 U.S.C. §28-28k and the regulations thereunder (43 CFR Part 3830).
- The claimant(s) must fill in the dates in paragraph 1 for the beginning and ending of the assessment year for which this waiver is sought.
- 3. The claimant(s) must fill in the date in paragraph 2 for the beginning of the assessment year for which this waiver is sought.
- 4. All claim and site names and BLM serial numbers must be listed for the mining claims, mill sites, and tunnel sites for which the waiver is sought.
- 5. All owners of the mining claims, mill sites, and tunnel sites and their addresses must be given.
- 6. This waiver form must be signed by all the claimants or their designated agent, in original form. If an agent is designated, a notarized designation of agent, signed by all of the claimants with proper address given, must be submitted with this waiver.
- 7. This form must be filed no later than September 1st for the upcoming assessment year in the BLM State Office where the mining claims or sites are recorded, or the waiver cannot be granted by the BLM. (Example: To obtain a waiver for the assessment year 2012, which begins on September 1, 2011, you must qualify for and file for a waiver no later than September 1, 2011, in the proper BLM State Office.)
- 8. For all mining claims which require assessment work, you must record an affidavit of labor on or before the December 30th immediately following the filing of this waiver. For all other mining claims or sites waived, you must record a notice of intent to hold on or before the December 30th immediately following the filing of this waiver.
- Mill and tunnel sites may also be listed on this waiver and be waived from payment of the maintenance fee. A notice of intent to hold for these sites is required to be filed by the December 30th following the filing of this waiver.

(Continued on page 3)

(Form 3830-2, page 2)

When Recorded I	Return Document to:				7	(0.55
Daniel	5 Bergen					
13088 N Peoria	AZ 85381					
1 601 14	112 22291					
☐ Check here i	s this is a change of address.					
AFFIDAVIT OF P	ERFORMANCE OF ANNUAL V	MODK				
	THE STREET OF AIRPORT	WORK			was, .	
1. State of Arizona	, County of Yavapi	ss:	BLM		OH.	<u> </u>
	niel G Bergen		Date		HOENIX, ARIZON	AZ AZ
	ess) 13088 N 84 L		Stamp		× -	STA MON
·					ARI.	
city Pearl	aCounty	10.1.6.0.0.0			701	⊚ •
		•	L		->	_ =
Cignicen years or	5381 being duly sworn, dage, and that all of the facts set	TORD IN this attidavit sub	iect to the	provicio	ne and non	altica of 10
O.O.O. TOO I perta	ining to the filing of false, fictition to the best of my knowledge, inf	us. Or traudulent stateme	nts with th	e United	States, ar	e true and
4. Owner's name	and address (If not shown in Iter	ms 1-3 above).				
5. That I am perso	nally acquainted with the mining	r claim(s). The work and	improvem	onto wor		
expense of the ow	ner(s) of said claim(s). Said con	ntiguous group of claims,	listed on t	nis were	e made by nent, are s	and at the ituated in th
	(optional) Mining District	· ·		County,	Arizona.	
Line AMC		COUNTY RECORDE	R	TWP	RNG	SEC
NO.	<u></u>	DATA (If available)				
1 3.529	1 255 21111	1-26-2000	1	2N	IW	548
2 3529	18 Butt Ugly	9-10-1990	1	X.ZN	iw	27+28
3						
4		·				
5				· · · · · · · · · · · · · · · · · · ·		
6						
L <u>~</u>				·		<u> </u>

Form: MCF108 Revised July 2014 Page 1 of 2

See ATTachment

				BLM Date Stamp		PHOENIX, ARIZONA	2015 FEB 18 A 10:	RECEIVED
7								
8								
9								
10								
Septen upon s a conti 7. That Dan 8. That	nber 1, 20 15 aid claim(s) or guous group o it the following part the work and the CTell or a vel	dates starting at 12 o'clock not at least \$	dollars worth of words group of clared not including the larger and Lame are: Panel 1	vork and implaims for the bocation work and improvem S Kasar	rovements venefit of all, and all, and all, and all, and all, and all, and all all all all all all all all all al	wholly o	e and p or partly n:	oerformed of outside of
		SWORN TO before me, a No	otary Public, this _	<u> 18</u>	day of <u>Fe</u>	brua	<u> </u>	15_
Notary	Public 0	Bergen llf C. Sanch ires 8-10-18	ez			•	J	
Arizon	u of Land Mar la State Office llm.gov/az	_		o.: <u>CASH</u> No.: <u>323</u>	Init	10 =	20 sc	

Alexis Christine Sanchez

Form: MCF108

Notary Public

Maricopa County, Arizona

My Comm. Expires 08-10/18 orm is available from the Arizona Geological Survey and may be reproduced.

United States Department of the Interior Bureau of Land Management

Receipt

L'ANDS/RECREATION & PLANNING ONE N CENTRAL AVE PHOENIX, AZ 85004 -2203 Phone: 602-417-9200

No:

3231075

Transaction #: 3325142
Date of Transaction: 02/18/2015

CUSTOMER:

DANIEL G BERGEN
13088 N 84TH LN
PEORIA,AZ 85381-8131 US

LINE #	QTY	DESCRIPTION	REMARKS	UNIT PRICE	TOTAL
1	1.00	LOCATABLE MINERALS / MINING CLAIMS- NOT NEW-UNADJUD,ONE AUTH NO. ONLY / MINING CLAIM MONEY RECEIVED CASES: AMC352947/\$20.00	WAIVER 2016	- n/a -	20.00
			TOTA	AL:	\$20.00

		PAYMENT INFORMATIO	N	
1	AMOUNT:	20.00	POSTMARKED:	N/A
	TYPE:	CASH	RECEIVED:	02/18/2015
		BERGEN, DANIEL G 13088 N 84TH LN PEORIA AZ 85381-8131 US		

REMARKS	
	\ \ \ \ \ \ \ \ \ \ \ \ \ \ \ \ \ \ \

This receipt was generated by the automated BLM Collections and Billing System and is a paper representation of a portion of the official electronic record contained therein.



Form 3830-2 (November 2010)

UNITED STATES DEPARTMENT OF THE INTERIOR BUREAU OF LAND MANAGEMENT

1007

AMC 352947

FORM APPROVED OMB NO. 1004-0114 Expires: August 31, 2013

BLM RECORDATION SERIAL NUMBER

MAINTENANCE FEE WAIVER CERTIFICATION

SEE INSTRUCTIONS ON PAGE 2

4.	this small miner waiver is filed for the assessment year beginning on September 1, 4 6 1 5
2	The undersigned and all related parties owned ten or fewer mining claims, mill, or tunnel sites located and maintained on Federal lands in the United States
	the director plant and an related plantes owned ten or lewer mining claims, intuit, or tunner sites located and maintained on rederal lands in the United States
	of America on September 1, 2 0 14

The undersigned have performed the assessment work required by law for each mining claim listed prior to filing this waiver and understand that by filing this form, the undersigned must file an affidavit of assessment work with the Bureau of Land Management (BLM) by the December 30th following the filing of this waiver.

4. The undersigned understand that if the assessment work obligation has not yet come due under 30 U.S.C. 28 (for those claims in their first assessment year only), a notice of intent to hold reciting this condition must be recorded by the December 30th following the filing of this waiver.

5. The undersigned understand that mill and tunnel sites may also be listed on this waiver and be waived from payment of the maintenance fee, and that a notice of intent to hold for these sites is required to be filed with the BLM by the December 30th following the filing of this waiver.

 The undersigned understand and acknowledge that pursuant to 43 U.S.C. 1212 and 18 U.S.C. 1001, the filing or recording of a false, fictitious, or fraudulent document with the BLM may result in a fine of up to \$250,000, a prison term not to exceed five years, or both.

7. The mining claims, mill or tunnel sites for which this waiver from payment of the maintenance fees is requested are:

CLAIM OR SITE NAME

2. Bull light	35 29 4	8
3.		and the second s
4.		
5.		
6.		
7.		
8.		
9.		
10.		
The owner(s) (claimants) of the above mining claims and sites are:		
Paniel G Bergen (Owner's Name - Please Print)	Daniel & Be	igen
		s Signature)
130 68 N 84 Lane	Peoria	MZ 85381
(Owner's Mailing Address)	(City)	(State) (Zip Code)
Gary J Newman	Dang J Neu	man Beager Agent For
(Owner's Name - Please Print)	(Owner's	s Signature)
10124 Chapala CT	Albuquerque	NM 87111
(Owner's Mailing Address)	(City)	(State) (Zip Code)
James Kasarskis	Jones Pesarsoni (Owner's	Non Bergen Agent For
(Owner's Name - Please Print)		Signature)
3325 E Grandcanyon Pr (Owner's Mailing Address)	ChandLer (City)	AZ 85249
(Owner's Maning Address)	(City)	(State) (Zip Code)
Lauren Cander	Lauren Carde	Dan Bergen Agent For
(Owner's Name - Please Print)	(Owner's	Signature)
3645 West Polmaire	Phoenix	AZ 8505/
(Owner's Mailing Address) Mak	12 2014 (City)	(State) (Zip Code)
Continued on page 2)	12 2014 (City) SEP 23	2014 NWV 23 192/3

Lou Olson	Lon Olso		H.
(Owner's Name - Please Print)	Phoen X	ner's Signature) #17	
(Owner's Mailing Address)	(City)	(State)	(Zip Code)
(Owner's Name - Please Print)	(Owi	ner's Signature)	
(Owner's Mailing Address)	(City)	(State)	(Zip Code)
(Owner's Name - Please Print)	(Own	ner's Signature)	
(Owner's Mailing Address)	(City)	(State)	(Zip Code)
(Owner's Name - Please Print)	(Own	ner's Signature)	
(Owner's Mailing Address)	(City)	(State)	(Zip Code)

INSTRUCTIONS

- 1. This certification is made under the provisions of 43 U.S.C. § 1744 and 30 U.S.C. §28-28k and the regulations thereunder (43 CFR Part 3830).
- 2. The claimant(s) must fill in the dates in paragraph 1 for the beginning and ending of the assessment year for which this waiver is sought.
- 3. The claimant(s) must fill in the date in paragraph 2 for the beginning of the assessment year for which this waiver is sought.
- 4. All claim and site names and BLM serial numbers must be listed for the mining claims, mill sites, and tunnel sites for which the waiver is sought.
- 5. All owners of the mining claims, mill sites, and tunnel sites and their addresses must be given.

false, fictitious or fraudulent statements or representations as to any matter within its jurisdiction.

- 6. This waiver form must be signed by all the claimants or their designated agent, in original form. If an agent is designated, a notarized designation of agent, signed by all of the claimants with proper address given, must be submitted with this waiver.
- 7. This form must be filed no later than September 1st for the upcoming assessment year in the BLM State Office where the mining claims or sites are recorded, or the waiver cannot be granted by the BLM. (Example: To obtain a waiver for the assessment year 2012, which begins on September 1, 2011, you must qualify for and file for a waiver no later than September 1, 2011, in the proper BLM State Office.)
- 8. For all mining claims which require assessment work, you must record an affidavit of labor on or before the December 30th immediately following the filing of this waiver. For all other mining claims or sites waived, you must record a notice of intent to hold on or before the December 30th immediately following the filing of this waiver.
- 9. Mill and tunnel sites may also be listed on this waiver and be waived from payment of the maintenance fee. A notice of intent to hold for these sites is required to be filed by the December 30th following the filing of this waiver.

PHOENIX, ARIZONA

AND STATE OF FICE OF STATE OF FICE OF

orm 3830-2 (November 2010)



DEPARTMENT OF THE INTERIOR BUREAU OF LAND MANAGEMENT CARTERS NAME

FOR LAUREN

MAINTENANCE FEE WAIVER CERTIFICATION AND STENANCE

FORM APPROVED OMB NO. 1004-0114 Expires: August 31, 2013

SEE INSTRUCTIONS ON PAGE 2

1. This small miner waiver is filed for the assessment year beginning on September 1, 26 15 and ending on September 1, 26 15 2. The undersigned and all related parties owned ten or fewer mining claims, mill, or tunnel sites located and maintained on Federal lands in the United States

3. The undersigned have performed the assessment work required by law for each mining claim listed prior to filing this waiver and understand that by filing this form, the undersigned must file an affidavit of assessment work with the Bureau of Land Management (BLM) by the December 30th following the filing of this waiver. 4. The undersigned understand that if the assessment work obligation has not yet come due under 30 U.S.C. 28 (for those claims in their first assessment year only),

a notice of intent to hold reciting this condition must be recorded by the December 30th following the filing of this waiver.

5. The undersigned understand that mill and tunnel sites may also be listed on this waiver and be waived from payment of the maintenance fee, and that a notice of intent to hold for these sites is required to be filed with the BLM by the December 30th following the filing of this waiver.

The undersigned understand and acknowledge that pursuant to 43 U.S.C. 1212 and 18 U.S.C. 1001, the filing or recording of a false, fictitious, or fraudulent

document with the BLM may result in a fine of up to \$250,000, a prison term not to. The mining claims, mill or tunnel sites for which this waiver from payment of the CLAIM OR SITE NAME	BLM RECORDATION SERIAL NUMBER
	352947
Bull Chip	3529482 2 5
BUTT Ugly	0 - >
, 31	AUG CO
	× N = m
	5 5
	R P P
	A F C
	0 11
	OCCUPATOR NEMO-LEGISTETT
e owner(s) (claimants) of the above mining claims and sites are:	QUESTIONABLE FOR GOOD REPRODUCTION
OWINIA) (Juniaman) or and are	\bigcap -
D. HEL G BERGEN	Vanue D Bergen
DANIEL G. BERG-EN (Owner's Name - Please Print)	(Owner's Signature)
	Peoría AZ 85381
130 58 N 84 Lane (Owner's Meiling Address)	(City) (State) (Zip Code)
(Owner a manual and a second	0.4
C. AU T NEWMAN	Dary J Nowman (Owner's Signature)
GARY J. NEWMAN (Owner's Name - Please Print)	
	Albuquerone NM 8/11/
(Owner's Mailing Address)	(City) (State) (Zip Code)
(Owige 5 Maring Address)	0.6
Times Kisanskis	(Owner's Signature)
JAMES KASARS KIS (Owner's Name - Please Print)	(Owner's Signature)
100	Chandler AZ 8524°
(Owner's Mailing Address)	(City) (State) (Zip Code
(Owner a manifestation)	
Garage Const	Lauren Corder
(Owner's Name - Please Print)	(Owner's Signature)
7 0 1 10 2	Phoenix AZ 8505
7073	(City) (State) (Zip Code
(Owner's Mailing Address)	(City)
7073	(City)

			19 1
LOU OLSON (LEWOLSON) (Owner's Name - Please Print)	Lon Olan	moter (Dson
1634 W Wahalla Lane		vner's Signature)	
(Owner's Mailing Address)	Phoenix	#Z	8502
	(City)	ver is sought. ites for which the waiver lesignated, a notarized de where the mining claims 012, which begins on Sep cember 30th immediately before the December 30	(Zip Code)
(Owner's Name - Please Print)			
(Owned 3 Name - Flease Print)	(Ov	mer's Signature)	
(Owner's Mailing Address)	(Cita)		U. Contract
	(City)	(State)	(Zip Code)
(Owner's Name - Please Print)	10,0		
(and a rease time)	On the state of th	ner's Signature)	-
(Owner's Mailing Address)	(City)	(5444)	(7:-0-1)
	((State)	(Zip Code)
(Owner's Name - Please Print)	(0		
	(Own	er's Signature)	
(Owner's Mailing Address)	(City)	(State)	(Zip Code)
the claimant(s) must fill in the date in paragraph 2 for the beginning of the assult claim and site names and BLM serial numbers must be listed for the mining li owners of the mining claims, mill sites, and tunnel sites and their addresses this waiver form must be signed by all the claimants or their designated agent, signed by all of the claimants with proper address given, must be submit form must be filed no later than September 1st for the upcoming assessme corded, or the waiver cannot be granted by the BLM. (Example: To obtain a voice of the waiver and file for a waiver no later than September 1, 2011, in the rall mining claims which require assessment work, you must record an affiding of this waiver. For all other mining claims or sites waived, you must record lilowing the filing of this waiver.	sessment year for which this waiver g claims, mill sites, and tunnel sites a must be given. In original form. If an agent is desisted with this waiver. In year in the BLM State Office who waiver for the assessment year 2012 to proper BLM State Office.)	n this waiver is sought. is sought. for which the waiver is gnated, a notarized desi ere the mining claims or c, which begins on Septe	sought. gnation of r sites are ember 1, 2011,
equired to be filed by the December 30th following the filing of this waiver.	nent of the maintainer.	1010 the December 30th	immediatala
g and this waiver.	nent of the maintenance fee. A notice	e of intent to hold for the	immediatela
g and and waiver.	nent of the maintenance fee. A notice	e of intent to hold for th	immediatela
S and straig of this Walver.	nent of the maintenance fee. A notice	e of intent to hold for th	immediately.
S and stanger and waiver.	nent of the maintenance fee. A notice	e of intent to hold for th	immediatala
S and stanger, this Walver.	nent of the maintenance fee. A notice	e of intent to hold for th	immediatela
RECORDERS MEMO: LEGIDILITA	nent of the maintenance fee. A notice	be of intent to hold for the	immediatala
RECORDERS MEMO: LEGIBILITY QUESTIONABLE FOR GOOD REPRODUCTION	nent of the maintenance fee. A notice	e of intent to hold for th	immediately lese sites is

(Continued on page 3)

(Form 3830-2, page 2)

RECEIVED ATATE OFFICE

Pan 130	ecorded Return	Document to: BY Lane 2 85381					
		is a change of address.					
E-mail a	ddress:						
1. State 6 2. I (Nam 3. Reside City State eighteen U.S.C. 11 correct a	e at (Address)	iel 6 Ber	pose and say that I amorth in this affidavit, subs, or fraudulent statemer mation and belief.	pject to the pro ents with the U	visions ar Inited Stat	nd pen tes, are	AZ STATE OFFICE more than alties of 18 etrue and
5. That I expense	am personally a of the owner(s)	acquainted with the mining of said claim(s). Said conti _ (optional) Mining District;	guous group of claims,	listed on this	document	t, are s	and at the ituated in th
Line No.	AMC NUMBER	CLAIM/SITE NAME	COUNTY RECORDE DATA (If available)	ER T	NP F	RNG	SEC
1	352947	Bull Chip	1-20-200	0 12	N	W	548
2	352948	BUTT Haby	9-10-19	99 12,2	NII	W	27+28
3	Constructing Space (C. C.) Supplies	the statement of the same of t					
4							,
5							
6							

MARV2 2014

BY: PM

Form: MCF108 Revised Jan. 2006 Page 1 of 2

			D	LM Date tamp	PHOENIX. ARIZONA	M AZ STATE OFFICE
7						
8						
9	County former		,			
10			-			
upon s a conti 7. That Pan 8. That Fan a v	aid claim(s) or guous group of the following the work and Len T	upon one or more of a contint of claims for the benefit of all, persons were employed to p	ere: Filled	improvements de	scribed herei	n:
SUBS By: Notary	CRIBED AND	SWORN TO before me, a N	otary Public, this		Roxana Estr Notary Put Maricopa County y Comm. Expire	rada olic y, Arizona
Burea Arizo	ommission Exp au of Land Ma na State Offic az.blm.gov	nagement	No. of Clair Check No.: Receipt No. For BLM Us	<u>CC</u> In: 2986095		20

Form: MCF108 Revised Jan. 2006 Page 2 of 2

United States Department of the Interior Bureau of Land Management

Receipt

LANDS/RECREATION & PLANNING ONE N CENTRAL AVE PHOENIX, AZ 85004 -2203

Phone: 602-417-9200

No:

2986095

Transaction #: 3075134

Date of Transaction: 03/10/2014

CUSTOMER:

DANIEL G BERGEN

13088 N 84TH LN

PEORIA,AZ 85381-8131 US

LINE #	QTY	DESCRIPTION	REMARKS	UNIT PRICE	TOTAL	
1	1.00	LOCATABLE MINERALS / MINING CLAIMS- NOT NEW-UNADJUD,ONE AUTH NO. ONLY / MINING CLAIM MONEY RECEIVED CASES: AMC352947/\$20.00	WAV 2015 & POL 2014 (2)	- n/a -	20.00	
TOTAL: \$						

PAYMENT INFORMATION										
NOTE: I	NOTE: Items will appear on credit card statement as "Bureau of Land Mgmt CO".									
1	AMOUNT:	20.00	POSTMARKED:	N/A						
	TYPE:	CREDIT CARD	RECEIVED:	03/10/2014						
	NAME:	BERGEN, DANIEL G 13088 N 84TH LN PEORIA AZ 85381-8131 US								
	 	XXXXXXXXXXXX8402	AUTH CODE:	010531						
	NAME ON CARD:	DANIEL G BERGEN								
	EXPIRES:	09/2016								
	SIGNATURE:									

REMARKS	

This receipt was generated by the automated BLM Collections and Billing System and is a paper representation of a portion of the official electronic record contained therein.

I Gory Newmon, do hereby authorize Pan Bergen to Sign on my behalf for the Collowing two gold mining claims: But Ugly Ama 352948 and Bull Chip AMC 352947 This was Signed before me by Gary Newman on December 27th 1999 OFFICIAL SEAL JOY TRUJILLO NOTARY PUBLIC STATE OF NEW MEXICO My commission expires 11512002 Swing Pad-CL 16829, Swing Pad Refill-CL 16960 @1997 Franklin Covey Co. Printed in USA

Jim Kasarskis 10066 E. Friess Dr. Scottsdale, AZ. 85260

Dear BLM,

I, James Kasarskis, do hereby give Dan Bergen Power of Agent to sign for me in regard to the following 2 mineral claims:

AMC# 352947 - Bull Chip on Turkey Creek

AMC# 352948 - Butt Ugly on Big Bug Creek

The Power of Agent is effective through September 11, 2001. If there are any questions, please contact me at (480) 391-1883.

Sincerely

Jim Kasarskis

COUNTY OF MARICOPA

This instrument was acknowledged before me this

Clasaro

day of lecenter, 19 42, by James Kasaskis

In witness whereof I herewith set my hand and official seal

__NOTARY PUBLIC



S.L.M. AZ STATE OFFICE

ZOD JAN -4 P 2: 23

PHOENIX. ARIZONA

December 31, 1999

Lauren W. Carter 6001 W. Avalon Dr. Phoenix, AZ 85033

Dear BLM,

I Lauren W. Carter, do hereby give Dan Bergen Power of Agent to sign for me in regard to the following 2 mining claims,

AMC# 352947 - Bull Chip on Turkey Creek AMC# 352948 - Butt Ugly on Big Bug Creek

The Power of Agent is effective through September 11, 2001.


Scincerely,

Laceren W. Carler

Lauren W. Carter

B.L.M. RECEIVED

ZOOD JAN -4 P 2: 2





11-19-14 MY NAME IS NOT RIGHT ON MAINTENANCE

FOR CLAM # 352947 AND CERTIFICATION 352948011 SHOULD BE LEWIS OLSON. CURRENTLY SHOWS LOU OLSON

Janie Older


State of Avizona Country of Maricopa

To: BLM

On this 19th day of November 2014 before me, Nancy Najen the undersigned Natury Public, personally appeared Lewis Olson

Manay

NANCY NAJERA Notary Public - Arizona Maricopa County



Form 3830-2 (September 2010)

UN STATES DEPARTMENT OF THE INTERIOR BUREAU OF LAND MANAGEMENT



352947

FORM APPROVED OMB NO. 1004-0114 Expires: August 31, 2013

MAINTENANCE FEE WAIVER CERTIFICATION

SEE INSTRUCTIONS ON PAGE 2

. Thi	is small miner	waiver is fi	iled for the assess	ment year beginni	ing on September	r 1, 2013	and ending on S	September 1	,201	4
-------	----------------	--------------	---------------------	-------------------	------------------	-----------	-----------------	-------------	------	---

2. The undersigned and all related parties owned ten or fewer mining claims, mill, or tunnel sites located and maintained on Federal lands in the United States of America on September 1, 2013.

3. The undersigned have performed the assessment work required by law for each mining claim listed prior to filing this waiver and understand that by filing this form, an affidavit of assessment work must be recorded by the December 30th following the filing of this waiver.

4. The undersigned understand that if the assessment work obligation has not yet come due under 30 U.S.C. 28 (for those claims in their first assessment year only), a notice of intent to hold reciting this condition must be recorded by the December 30th following the filing of this waiver.

5. The undersigned understand that mill and tunnel sites may also be listed upon this waiver and be waived from payment of the maintenance fee, and that a notice of intent to hold for these sites is required to be recorded by the December 30th immediately following the filing of this waiver.

6. The undersigned understand and acknowledge that pursuant to 43 U.S.C. 1212 and 18 U.S.C. 1001, the filing or recording of a false, fictitious, or fraudulent document with the Bureau of Land Management may result in a fine of up to \$250,000, a prison term not to exceed five years, or both. 7. The mining claims, mill or tunnel sites for which this waiver from payment of the maintenance fees is requested are: CLAIM OR SITE NAME BLM RECORDATION SERIAL NUMBER 1. 3. 4. 5. 6. 7. 8. 9. 10. The owner(s) (claimants) of the above mining claims and sites are: Wan 6 Berger QNIEL 6 Bergen (Owner's Name - Please Print) (Street or P.O. Box) Newman (Owner's Name - Please Print) (Street or P.O. Box) (Owner's Name - Please Print) Owner's Signature) (Zip Code) (City) (State) (Continued on page 2)

Lauren	CarTer	V	Lauren	Carter		•
	(Owner's Name - Please Print)			(Owner's Sign	nature)	
3045	(Street or P.O. Box)	^ e	Phoenix (City	/)	AZ (State)	8505/ (Zip Code)
Lou	OLSON (Owner's Name - Please Print)	✓	Low	Olson (Owner's Sign	nature)	
1634	Wahalla Co (Street or P.O. Box)	ine_	Phoen(X)		AZ (State)	(Zip Code)
	(Owner's Name - Please Print)			(Owner's Sign	nature)	
	(Street or P.O. Box)		(City	<i>y</i>)	(State)	(Zip Code)
	r					
	(Owner's Name - Please Print)		·	(Owner's Sign	nature)	
	(Street or P.O. Box)		(City	y)	(State)	(Zip Code)

INSTRUCTIONS

- 1. This certification is made under the provisions of §1744 of Title 43 and § 28-28k of Title 30 of the United States Code; and the regulations thereunder (43 CFR Part 3830).
- 2. The claimant(s) must fill in the dates in paragraph 1 for the beginning and ending of the assessment year for which this waiver is sought.
- 3. The claimant(s) must fill in the date in paragraph 2 for the beginning of the assessment year for which this waiver is sought.

agency of the United States any false, fictitious or fraudulent statements or representations as to any matter within its jurisdiction.

- 4. All claim and site names and Bureau of Land Management (BLM) serial numbers must be listed for the mining claims, mill sites, and tunnel sites for which the waiver is sought.
- 5. All owners of the mining claims, mill sites, and tunnel sites and their addresses must be given.
- 6. This waiver form must be signed by all the claimants or their designated agent, in original form. If an agent is designated, a notarized designation of agent, signed by all of the claimants with proper address given, must be submitted with this waiver.
- 7. This form must be filed no later than September 1st for the upcoming assessment year in the BLM State Office where the mining claims or sites are recorded, or the waiver cannot be granted by the BLM. (Example: To obtain a waiver for the assessment year 2012, which begins on September 1, 2011, you must qualify for and file for a waiver no later than September 1, 2011, in the proper BLM State Office.)
- 8. For all mining claims which require assessment work, you must record an affidavit of labor on or before the December 30th immediately following the filing of this waiver. For all other mining claims or sites waived, you must record a notice of intent to hold on or before the December 30th immediately following the filing of this waiver.
- 9. Mill and tunnel sites may also be listed upon this waiver and be waived from payment of the maintenance fee. A notice of intent to hold for these sites is required to be filed by the December 30th following the filing of this waiver.

SEP 11 2013

PHOENIX, ARIZONA

YANO ASU JAISTAO AOA BLM AZ STATE OFFICE BECEIVED

Danie 13088	L G	Dergen	2					
Peor	ia r	7 8538						
☐ Check h	nere is this	is a change of	address					
AFFIDAVIT	OF PERFO	ORMANCE OF	ANNUAL W	ORK		-1.	~	(J.)
1. State of Ar	izona, Cou	unty of	ava oi	SS:	DIM	3		and a
		eh 6			BLM Date		Annual Control	Na Na
			- 1	Lane	Stamp	~	00	30
o colao at ,	(Address)	13000	14 04	Lane		20	U	营
Oite O	7 - 4)		PHOENIX, ARIZONA		7
				laricopa			UT E	77
J.S.C. 1001 porrect accord	pertaining to the	to the filing of fa best of my kno	alse, fictitious	epose and say that I am orth in this affidavit, subs, or fraudulent stateme rmation and belief.	lect to th	a provicio	no and no	maltina of 10
5. That I am pexpense of the	ersonally a e owner(s)	acquainted with of said claim(s _ (optional) Mir	s). Said conti	claim(s). The work and guous group of claims,	improvei listed on	this docu	e made b ment, are , Arizona.	situated in th
Line No. N	AMC UMBER	CLAIM/SIT	E NAME	COUNTY RECORDE DATA (If available)	R	TWP	RNG	SEC
1 35	2947	Bull	Chip	1-24-200	00	12 N	1W	5+8
2 35	2948	BUTT	Ughr	9-10-19	199	12,2 N	IW	27+28

Line No.	AMC NUMBER	CLAIM/SITE NAME	COUNTY RECORDER DATA (If available)	TWP	RNG	SEC
1	352947	Bull Chip	1-26-2000	12 N	1 W	5+8
2	352948	BUTT Ughy	9-10-1999	12.2 N	IW	27+28
3		J /				
4						
5						
6						

Form: MCF108 Revised Jan. 2006 Page 1 of 2



								l	_
				BLM Date Stamp			ZIII HAY	BLH AZ	
٠						X P	60		
					i		Ū	He H	
						And the second			
7							ഗ	F	
8									
					·				
9								·	
10				1 00 1 3		n at 12	o'clor	ck noon	
a cont	iguous group o	dates starting at 12 o'clock not at least \$	erform the work	and improvem	nents desci	ribed h	nerein:		
Day	wel Ber	rnen Gary Ne	ewman_	James	1/a5a	15K	<u> </u>	Slep	henb
8. Tha	at the work and	l improvements performed We	ere: FILLed	(in h	ohes_	10	ra	ad u	1ay
re i	()	E 11 24 Trace	Fran road	world a	ľanθ	بر لاجع	56	U (C	70
an 8	l meTo	al detected +	Filled	IN ho	LPS	IN	7.7	rea n	n Ded
		13 Signature: Name	1 Beige			^			
SUBS	CRIBED AND	SWORN TO before me, a N	lotary Public, this	grn	_ day of \int	May		2017	
1	Daniel t	Sygen			NOTA		M Dav	is RIZONA	
Notar	ry Public					y Comm	PA COU ission Ex 24: 2018	pires	8
Му С	ommission Ex	pires Sept 24, CO	13						§9
		1	No. of	Claims:	2 x	\$10		200	0
	au of Land M		Check		Init.		<u>_</u> <u>S</u>	<u></u>	-
	ona State Offi v.az.blm.gov	C e	Receip	t No.: <u>27</u>	39181	-			
			For BL	M Use Only					
					•				

Form: MCF108 Revised Jan. 2006 Page 2 of 2

LANDS/RECREATION & PLANNING ONE N CENTRAL AVE

PHOENIX, AZ 85004 -2203

No:

2789181

Receipt

Phone: 602-417-9200

Transaction #: 2873859

Date of Transaction: 05/08/2013

CUSTOMER:

DANIEL G BERGEN

13088 N 84TH LN

PEORIA,AZ 85381-8131 US

LINE #	QTY	DESCRIPTION	REMARKS	UNIT PRICE	TOTAL
1	1.00	1.2,, 01.200,,01.200	WAIVER & POL (2)	- n/a -	20.00
			TOTA	L:	\$20.00

	PAYMENT INFORMATION						
NOTE: Ite	ems will appear on cree	dit card statement as "Bureau of Land Mgm	t CO".				
1	AMOUNT:	20.00	POSTMARKED:	N/A			
	TYPE:	CREDIT CARD	RECEIVED:	05/08/2013			
	NAME:	BERGEN, DANIEL G 13088 N 84TH LN PEORIA AZ 85381-8131 US					
	CARD NO:	XXXXXXXXXXX8891	AUTH CODE:	008214			
	NAME ON CARD:	DANIEL G BERGEN					
	EXPIRES:	08/2013					
	SIGNATURE:						

REMARKS	

This receipt was generated by the automated BLM Collections and Billing System and is a paper representation of a portion of the official electronic record contained therein.

U.S. DEPARTMENT OF THE INTERIOR BUREAU OF LAND MANAGEMENT



Mining Claims

Serial Number

Last modified: 07/01/2013 12:49:45

Status: ACTIVE

AMC352947

View Vold Delete Copy

Serial Register Page

Case Header Details

Case Type	Claim Name	Commodity	Lead File Nr	Case Acres	Curr Mnt Fee
384201	BULL CHIP		AMC352947	100.000	\$700.00

Update Header Details

Owner Details

Search Criteria:	Search Column:	Search				-10
Proprietor Name((LFI) Int Rel	Address	Address2	City	State	Zip
BERGEN DANIEL	58	13088 N 84TH LN		PEORIA	AZ	853818131
NEWMAN GARY	58	10124 CHAPALA CT NE		ALBUQUERQUE	NM	871114920
KASARSKIS JAMES	58	3325 E GRAND CANYON DR		CHANDLER	AZ	852493445
CARTER LAUREN	58	3045 W PALMAIRE AVE		PHOENIX	AZ	850518443
OLSEN LOU	58	1634 W WAHALLA LN		PHOENIX	AZ	850274243

Update Customer Details # Customers: 5 Update Multiple Cases

Land Description Details

/leridian:	Tow	nship:		Ra	nge:	Γ.		Sectio	n: [\$	Search Column:	
Meridian	Twp	Range	Sec	ΝE	NW	SW	SE	Geo S	County	Office	SMA
14	0120N	0010W	005				X	AZ	YAVAPAI	HASSAYAMPA FO	PRESCOTT NF
14	0120N	0010W	008	х			X	AZ	YAVAPAI	HASSAYAMPA FO	PRESCOTT NF

Action Details

	Date (mm/dd/yyyy)	Code	Action Taken	Action Remarks	Receipt N
	09/10/1999		LOCATION DATE		
2	12/09/1999	395	RECORDATION NOTICE RECD		
3	06/04/2012	483	SMALL MINER CERT FILED	2013	
4	05/08/2013	913	MAINT WAIVER DOC FILED	2014	
5	05/08/2013	480	EVID OF ASSMT FILED	2013	2789181
6	05/08/2013	392	MONIES RECEIVED	\$20.00;1	2789181
7	02/13/2013	396	TRF OF INTEREST FILED	BERGEN LINDA K	2696342

Rema Search	rks Criteria:	Search Column:	Search
Line #		Remarks	s
	No Data For	ınd	
	ndate Flemarks	# Remarks: 0	Undate Multiple Cases

Top of Screen

Form 3830-2 (September 2010)

UNITE TATES DEPARTMENT UI THE INTERIOR BUREAU OF LAND MANAGEMENT

MAINTENANCE FEE WAIVER CERTIFICATION

FORM APPROVED OMB NO. 1004-0114

Expires: August 31, 2013

SEE INSTRUCTIONS ON PAGE 2	AMC 352947
 This small miner waiver is filed for the assessment year beginning on September 1, 2 The undersigned and all related parties owned ten or fewer mining claims, mill, or tun United States of America on September 1, 2012. The undersigned have performed the assessment work required by law for each mining filing this form, an affidavit of assessment work must be recorded by the December 304. The undersigned understand that if the assessment work obligation has not yet come do assessment year only), a notice of intent to hold reciting this condition must be recorded. The undersigned understand that mill and tunnel sites may also be listed upon this wai that a notice of intent to hold for these sites is required to be recorded by the December 6. The undersigned understand and acknowledge that pursuant to 43 U.S.C. 1212 and 18 fraudulent document with the Bureau of Land Management may result in a fine of up. 	nel sites located and maintained on Federal lands in the g claim listed prior to filing this waiver and understand that by the following the filing of this waiver. The under 30 U.S.C. 28 (for those claims in their first ed by the December 30th following the filing of this waiver. The waiver and be waived from payment of the maintenance fee, and ar 30th immediately following the filing of this waiver. U.S.C. 1001, the filing or recording of a false, fictitious, or to \$250,000, a prison term not to exceed five years, or both.
7. The mining claims, mill or tunnel sites for which this waiver from payment of the mai	ntenance fees is requested are: BLM RECORDATION SERIAL NUMBER
CLAIM OR SITE NAME	
1. Ball Chip	352947
2. Butt laby	352948
3.	
4.	
5.	
6.	
7.	
8.	
9.	
10.	
The owner(s) (claimants) of the above mining claims and sites are: Paniel Bergen (Owner's Name - Please Print) 13088 N 84 Lane (Street or P.O. Box) Peoria AZ 85381 (City) (State) (Zip Code) Long Congress Name - Please Print) 10124 Chapala CT (Street or P.O. Box) albuquerque NM 87/// (City) (State) (Zip Code)	Owner's Signature) (Owner's Signature)
James Kasarskis (Owner's Name - Please Print)	(Owner's Signature)

(Continued on page 2)

NV 566

brand canyon (Street or P.O. Box)

> 12 (State)

85249 (Zip Code) the waiver enres the waiver filed 6/4/12.

RE 1/3/13

	0			76
Lauren Carter (Owner's Name - Please Print)	Lauren	Carter	_	
		(Owner's Sig	gnature)	
3045 West Palmaire	Phoenix		47	Q5051
(Street or P.O. Box)	(City)	1	(State	(Zip Code)
	NanX	Bergen		(Zip code)
Linda K Bergan	Executor	2	1200	~ ~ ^ ^
(Owner's Name - Please Print)	- FXECUION	(Owner's Sig	Ber	gen,
	0	(Owner's Sig	nature)	07201
3088 N84 Lane	reoria	4	SA	85381
(Street or P.O. Box)	(City)		(State)	(Zip Code)
			=벌-	
		2		7>
(Owner's Name - Please Print)		(Owner's Sig	nature)	TIES TO THE PERSON NAMED IN COLUMN T
			< 1	S
(Street or P.O. Box)	(City)		W (CLL)	
	(City)		(State)	(Zip Code)
			V V	
(O1-N			ુ ખ	-79
(Owner's Name - Please Print)		(Owner's Sig	nature) 🤗	CE
(Street or P.O. Box)	(City)	1 = (par)	(State)	(Zip Code)
Fitle 18 U.S.C. Section 1001 and Title 43 U.S.C. Section 1212 makes in the United States any false, fictitious or fraudulent statements	s or representations as to any ma	tter within its juriso	liction.	, department of
 This certification is made under the provisions of §1744 of Title 4 	INSTRUCTIONS 3 and § 28-28k of Title 30 of the	United States Code	e: and the re	coulations thereunder (4
C1 1c1 att 5050).				
The claimant(s) must fill in the dates in paragraph 1 for the beginn The claimant(s) must fill in the date in paragraph 2 for the beginning the control of the beginning the b	ing and ending of the assessmen	t year for which thi	s waiver is	sought.
All claim and site names and Bureau of Land Management (BLM)	ng of the assessment year for who serial numbers must be listed for	ich this waiver is s	ought.	and tunnal sites for
which the warver is sought.		t the mining claim.	5, 11111 51105,	and turnier sites for
All owners of the mining claims, mill sites, and tunnel sites and the	eir addresses must be given.			
This waiver form must be signed by all the claimants or their designagent, signed by all of the claimants with proper address given, must be signed by all of the claimants with proper address given, must be signed by all of the claimants with proper address given, must be signed by all of the claimants with proper address given, must be signed by all the claimants or their designation.	gnated agent, in original form. If	an agent is designa	ted, a notari	zed designation of
This form must be filed no later than September 1st for the upcom	ing assessment year in the RI M	State Office where	the mining	alaima ar aitas ara
recorded, or the waiver cannot be granted by the BLM. (Example	To obtain a waiver for the acces	sment year 2012 v	which begins	s on September 1 2011
you must qualify for and me for a waiver no later than September	1, 2011, in the proper BLM State	Office)		
For all mining claims which require assessment work, you must re	cord an affidavit of labor on or b	efore the Decembe	r 30th imme	ediately following the
filing of this waiver. For all other mining claims or sites waived, y following the filing of this waiver.	ou must record a notice of intent	to hold on or befor	e the Decen	nber 30th immediately
. Mill and tunnel sites may also be listed upon this waiver and be we required to be filed by the December 30th following the filing of the	nived from payment of the maintonis waiver.	enance fee. A notic	e of intent t	o hold for these sites is
e U				
w.				
0				
Q_		-	0	3
		100000	Grand Park	Pa.
		Agrand .		
		Sural,	Com I	>

FOR OFFICIAL DISE ONLY

DEPARTMENT OF THE INTERIOR BUREAU OF LAND MANAGEMENT

MAINTENANCE FEE WAIVER CERTIFICATION

FORM APPROVED OMB NO. 1004-0114

Expires: August 31, 2013

SEE INSTRUCTIONS ON PAGE 2	AMC 352947
1. This small miner waiver is filed for the assessment year beginning on September 1, 2012 and endi	ing on September 1, 20 3.

2. The undersigned and all related parties owned ten or fewer mining claims, mill, or tunnel sites located and maintained on Federal lands in the United States of America on September 1, 2012.

3. The undersigned have performed the assessment work required by law for each mining claim listed prior to filing this waiver and understand that by filing this form, an affidavit of assessment work must be recorded by the December 30th following the filing of this waiver.

4. The undersigned understand that if the assessment work obligation has not yet come due under 30 U.S.C. 28 (for those claims in their first assessment year only), a notice of intent to hold reciting this condition must be recorded by the December 30th following the filing of this waiver.

5. The undersigned understand that mill and tunnel sites may also be listed upon this waiver and be waived from payment of the maintenance fee, and that a notice of intent to hold for these sites is required to be recorded by the December 30th immediately following the filing of this waiver.

6. The undersigned understand and acknowledge that pursuant to 43 U.S.C. 1212 and 18 U.S.C. 1001, the filing or recording of a false, fictitious, or fraudulent document with the Bureau of Land Management may result in a fine of up to \$250,000, a prison term not to exceed five years, or both.

7. The mining claims, mill or tunnel sites for which this waiver from payment of the maintenance fees is requested are: CLAIM OR SITE NAME BLM RECORDATION SERIAL NUMBER 1. 2. 3. 4. 5. 6. 7. 8. 9. 10. The owner(s) (claimants) of the above mining claims and sites are: Owner's Name - Please Print) N 84 Lane hapala Kasarski (Owner's Name - Please Print) Grand canvon (Street or P.O. Box) (State) (Continued on page 2)

			4.
Lauren Carter (Owner's Name - Please Print) 3045 West Palmaire	Lauren Cart Owner	er	*
(Owner's Name - Please Print)	(Owner	's Signature)	
3045 Wast Palmaire	Phaenix	47	85051
(Street or P.O. Box)	(City)	(State)	(Zip Code)
(Owner's Name - Please Print)	(Owner	's Signature)	
(Street or P.O. Box)	(City)	(State)	(Zip Code)
(Owner's Name - Please Print)	(Owner	's Signature)	1 1 1 1 1 1 1 1 1 1 1 1 1 1 1 1 1 1 1
(Street or P.O. Box)	(City)	(State)	(Zip Code)
(Owner's Name - Please Print)	(Owner	's Signature)	
(Street or P.O. Box)	(City)	(State)	(Zip Code)
Title 18 U.S.C. Section 1001 and Title 43 U.S.C. Section 1212 makes agency of the United States any false, fictitious or fraudulent statement			epartment or
1. This certification is made under the provisions of §1744 of Title 4	INSTRUCTIONS 43 and § 28-28k of Title 30 of the United State	s Code; and the regu	lations thereunder
CFR Part 3830). 2. The claimant(s) must fill in the dates in paragraph 1 for the beginn	ning and anding of the accessment was for u.b.	: ala 41aiii	
 The claimant(s) must fill in the dates in paragraph 1 for the beging The claimant(s) must fill in the date in paragraph 2 for the beging 			ugnt.
4. All claim and site names and Bureau of Land Management (BLM			nd tunnel sites for
which the waiver is sought. All owners of the mining claims mill sites and tunnel sites and the	hair addraggag must be sizes		
5. All owners of the mining claims, mill sites, and tunnel sites and the			1 1:

- This waiver form must be signed by all the claimants or their designated agent, in original form. If an agent is designated, a notarized designation of agent, signed by all of the claimants with proper address given, must be submitted with this waiver.
- This form must be filed no later than September 1st for the upcoming assessment year in the BLM State Office where the mining claims or sites are recorded, or the waiver cannot be granted by the BLM. (Example: To obtain a waiver for the assessment year 2012, which begins on September 1, 2011, you must qualify for and file for a waiver no later than September 1, 2011, in the proper BLM State Office.)
- For all mining claims which require assessment work, you must record an affidavit of labor on or before the December 30th immediately following the filing of this waiver. For all other mining claims or sites waived, you must record a notice of intent to hold on or before the December 30th immediately following the filing of this waiver.
- Mill and tunnel sites may also be listed upon this waiver and be waived from payment of the maintenance fee. A notice of intent to hold for these sites is required to be filed by the December 30th following the filing of this waiver.

ONLY

PHOENIX, ARIZON

LAST WILL AND TESTAMENT OF

LINDA K. BERGEN

I, LINDA K. BERGEN, at this time residing in Omaha, Douglas County, Nebraska, being of sound mind and disposing memory, do hereby make, publish and declare this to be my Last Will and Testament:

Article I direct that all legal claims against my FIRST: including funeral expenses, expenses of last illness, all death, estate, inheritance and like taxes assessed, imposed or incurred in connection with my death and costs of administration be first paid by my Personal Representative.

I give, devise and bequeath all of the rest, residue SECOND: and remainder of my property, both real and personal and wherever located to my Husband, DANIEL G. BERGEN, to be his, absolutely and forever.

Article In the event my Husband, DANIEL G. BERGEN should prede-THIRD: cease me, or in the event of our simultaneous deaths, then and in such event, I give, devise and bequeath all of my property, both real and personal and wherever located to my Children, namely, STEPHANIE ANN BERGEN and CHRISTOPHER JOHN BERGEN, in equal shares, share and share alike.

In the event that the appointment of a Guardian and/or FOURTH: Conservator for my Children becomes necessary during their minority and my Husband is unable to act as such guardian

and/or conservator, then and in such event, I appoint E. DARLENE NEWMAN, to act as such Guardian and/or Conservator.

I hereby appoint my Husband, DANIEL G. BERGEN, to be Personal Representative of my Estate. In the event of his disability to act for any reason, then and in such event I appoint E. DARLENE NEWMAN, as my Personal Representative.

I hereby give to my Personal Representative or his successor, full power and authority to sell both real and personal property belonging to my Estate without being required to obtain an Order from any Court.

Article SEVENTH: I hereby revoke any and all prior Wills by me at any time made.

IN WITNESS WHEREOF, I have hereunto set my hand to this instrument at Papillion, Nebraska, on this 19th day of July, 1984.

Linda K. Bergew

I, LINDA K. BERGEN, the Testatrix, sign my name to this instrument this 1916 day of July, 1984, and being first duly sworn, do hereby declare to the undersigned authority that I sign and execute this instrument as my Last Will and that I sign it willingly, that I execute it as my free and voluntary act for the purposes therein expressed, and that I have reached the age of majority, and am of sound mind and under no constraint or undue influence.

> PHOENIX, ARIZOHA 01:11 A TS VON SIDS OWI BECENTED FILE

We, the witnesses, sign our names to this instrument, being first duly sworn, and do hereby declare to the undersigned authority that the Testatrix signs and executes this instrument as her Last Will and that she signs it willingly and that she executes it as her free and voluntary act for the purposes therein expressed, and that each of us, in the presence and hearing of the Testatrix, hereby signs this Will as witness to the Testatrix's signing, and that, to the best of our knowledge, the Testatrix has reached the age of majority, and is of sound mind and under no constraint or undue influence.

Bosalie De With
5206 So 95 Claya
Omaka, Nebraska
Mary V. Vitek
320 North This
Jung field, Nebraska

STATE OF NEBRASKA)
COUNTY OF SARPY)

Subscribed, sworn to and acknowledged before me by the Testatrix and subscribed and sworn to before me by the witnesses,

this $\frac{19^{16}}{}$ day of July, 1984.

Notary Public

GENERAL NOTARY - State of Nabrasko
CHRIS M. ARPS
My Comm. Exp. Dec. 23, 1996

"VERIFICATION BOX" (HOLD BETWEEN THUMB AND FOREFINGER, OR BREATHE ON IT. COLOR WILL CHANGE TO BLUE AND THEN RETURN.)

STATE OF ARIZONA

ME OF		CER		E OF DEA			D 10)5 - 0	344;	22
ME OF CEASED	A. FIRST	B. MIDDLE		C. LAST	S	EX		DATE		MONTH	DAY	YEAR
OF (LINDA	KATHRYN		BERGEN	2.		EMALE		TOBER		005	
COIFT.	American Indian, (specify tribe)	etc.) WAS DECEDENT OF (SPECIFY YES OR NO B.	HISPANIC ORIG D) NO	IN:	IF YES, INDICATE M CUBAN, ETC.	MEXICAN,	SPANISH, PUER	TO RICAN,	WAS DECE (SPECIFY	YES OR NO)	IN U.S. ARM	ED FORCES?
MARICOPA		B. TOWN OR CITY PEORIA			C. HOSPITAL OR INSTITUTION 13088 NO	RTH	(IF RESIDENCE 84TH LA		REET ADDRES	SS)	D. DO.	A EMER. PATIENT
TE OF MONTH	1 DAY YEAR 12 1951	AGE (YEARS LAST BIRTHDAY) BA. 54 B.		IF UNDER 1 DAY HRS. MIN.	MARRIED, NEVER WIDOWED, DIVORC 9. MAR	MARRIEI ED (SPEC	O, CIFY)	SURVIVIN SPOUSE		FWIFE, GIVE	MAIDEN NA	ME)
TE AND (if no Y OF BIRTH OMAHA , N	ot in USA, name country)	CITIZEN OF WHAT COUNTRY?	SPECIFY	SOCIAL SECU	0.		USUAL OCCUPATION OF WORLD	FION (Give king life, eve	ind of work	KIND OF		R INDUSTRY
SUAL A. STATE	B. COUNTY		TOWN OR CITY		D. ZIP CODE	Н	OW LONG IN AR			I B.	DUCATION	
ARIZONA	MAR	ICOPA	PEO		85381	16	. 15 YEAR	RS	17.	niunesi G	RADE COMP	LEIED
REET ADDRESS OF R. 13088 NORTH		INSIDE CITY LIMITS? (SPECIFY Yes or No.) YES	ON RES (SPECII	SERVATION FY Yes or No) NO	PREVIOUS STATE OF RESIDENCE	NEBR/	ASKA		ELEMENTAR (C	Y-SECONDAI	RY	COLLEGE (1-4 or 5 +)
HER'S ME	A. FIRST	B. MIDDLE	C. LAST		MOTHER'S MAIDEN NAME	1	A. FIRS	Т	B. MIDD	LE	C. LA	ST
SEB PRMANT'S SIGNATUR	BASTIAN		BRECI	ONSHIP TO	20.		THERESA STREET NO.	4000			BUTKU	IS
		- 0	R CREMATORY	USBAND - NAME/LOCATION CREMATORY	23. 13088 I	1	EMBALMER'	S SIGNATU	RE	AZ.	85381	
CREMATION ERAL HOME SUNLAN	25. 10/11/20 NAME ID MORTUARY 158	05 26. S STREET ADD 26 DEL WEBB B	SUNLAND RESS	- NAME/LOCATION CREMATORY, CITY A UN CITY, A	SUN CITY,	AZ.	EMBALMER' 27A. ▶ FUNERAL DI 29A. ▶	NOT E	MBALMED person acting	as such (SIC)	ATURE)	B. CERT. NO.
CREMATION ERAL HOME SUNLAN	25. 10/11/20 NAME D MORTUARY 158 E BEST OF MY KNOWLEDGE, O THE CAUSE(S) STATED.	05 26. S STREET ADD 26 DEL WEBB B	COREMATORY SUNLAND RESS LLVD., SI E TIME, DATE A	- NAME/LOCATION CREMATORY, CITY A UN CITY, A ND PLACE AND	SUN CITY, AND STATE Z. 85351	AZ. ON THE AT THE	EMBALMER 27A. FUNERAL DI 29A. BASIS OF EXAM TIME, DATE AND	NOT E REGION OF MANUAL PLACE OF	MBALMED person acting	as such (SIC)	ATURE)	B. CERT. NO.
CREMATION ERAL HOME SUNLAN	25. 10/11/20 NAME ID MORTUARY 158 IE BEST OF MY KNOWLEDGE, O THE CAUSE(S) STATED.	05 26. S STREET ADD 26 DEL WEBB B DEATH OCCURRED AT TH	GUNLAND RESS LVD., SI E TIME, DATE A HOUR OF DEA	- NAME/LOCATION CREMATORY, CITY A UN CITY, A ND PLACE AND	SUN CITY, AND STATE Z. 85351	ON THE AT THE 34. SIGNAND DATE S 35.	EMBALMER 27A. FUNERAL DI 29A. FUNERAL	NOT E REGION OF THE PROPERTY O	MBALMED person acting LD17	as such (SIC)	HOUR OF L	B. CERT. NO. B. CERT. NO. CEATH OCCURRENCE OF THE COUNTY
CREMATION FRAL HOME SUNLAN TO TH DUE TO JOURNAL ALLIAN AND ADDRESS OF	25. 10/11/20 NAME D MORTUARY 158 E BEST OF MY KNOWLEDGE, O THE CAUSE(S) STATED. SIGNED (Mo., Day, Year) OF ATTENDING PHYSICIAN INC.	O5 26. S STREET ADD 26 DEL WEBB B DEATH OCCURRED AT TH	GUNLAND RESS LVD., SI E TIME, DATE A HOUR OF DEA 32. (Type or print)	NAMEACCATION CREMATORY, CITYA UN CITY, A ND PLACE AND	SUN CITY, MEDICAL EXAMINER MEDICAL EXAMI	ON THE AT THE 34. SIGN AND DATE S 35. PRONCE 37. OUR DRIZED FOR THE ATTENDATE S 35.	EMBALMER 27A. FUNERAL DI 29A. SE BASIS OF EXANTIME, DATE AND NATURE SIGNED (Mo. Day OCTOBER UNICED DEAD (INCOME)	NOT E RESTOR OF AN AMERICAN AND A PLACE TO BOX OF A PLACE TO BOX O	MBALMED person acting LD17	as such (SIC)	HOUR OF L	B. CERT. NO.
CREMATION FRAL HOME SUNLAN TO TH DUE TO DUE TO SUNLAILUS AND AND ADDRESS OF OF Print) KEVIN REGISTERED AND ADDRESS OF	25. 10/11/20 NAME D MORTUARY 158 E BEST OF MY KNOWLEDGE, O THE CAUSE(S) STATED. SIGNATURE SIGNED (Mo., Day, Year) OF ATTENDING PHYSICIAN IF CERTIFIER, PHYSICIAN, MED D. HORN, MD, 701 REG. FILE NO.	O5 26. S STREET ADD 26 DEL WEBB B DEATH OCCURRED AT TH	HOUR OF DEA (Type or print) AL LAW ENFORCES AL LAW ENF	NAMEACCATION CREMATORY, CITYA UN CITY, A ND PLACE AND	SUN CITY, MEDICAL EXAMINER MEDICAL EXAMI	ON THE AT THE 34. SIGN AND DATE S 35. PRONCE 37. OUR DRIZED FOR THE ATTENDATE S 35.	EMBALMER 27A. FUNERAL DI 29A. FUNERAL	NOT E REGION OF THE PROPERTY O	MBALMED person acting person acting person acting person by the person p	as such (SIG) as such (SIG) as SE(S) AND	HOUR OF J. 36. PRONOUNC 2 38. AT	B. CERT NO. B. CERT NO.
CREMATION ERAL HOME SUNLAN TO TH DUE TO TO TH TO TH DUE TO TO TH TO TH DUE TO TO TH TO TO TH TO	25. 10/11/20 NAME ID MORTUARY 158 IE BEST OF MY KNOWLEDGE, O THE CAUSE(S) STATED. SIGNED (Mo., Day, Year) OF ATTENDING PHYSICIAN, MED D. HORN, MD, 701 REG. FILE NO. 43. 20444 A. IMMEDIATE CAUSE (F	STREET ADD 26 DEL WEBB B DEATH OCCURRED AT THE OTHER THAN CERTIFIER OCAL EXAMINER OR TRIBA W. JEFFERSON, S	HOUR OF DEA 32. (Type or print) AL LAW ENFORE ST., PHOE	CREMATORY, CITY A UN CITY, A ND PLACE AND TH CEMENT AUTHORITI NIX, AZ 850 GIN DEATH, (ENTER	SUN CITY, AND STATE Z. 85351 ATHOHINA AND STATE Z. 85351 AND STATE AND	ON THE AT THE 34. SIGN AND DATE S 35. PHONO STATE S THE S THE STATE S THE S TH	EMBALMER 27A. FUNERAL DI 29A. FUNERAL	NOT E RESTOR OF AN AMERICAN AND A PLACE TO BOX OF A PLACE TO BOX O	MBALMED person acting person acting person acting person by the person p	as such (SIG)	HOUR OF J. 36. PRONOUNC 2 38. AT	DEATH OCCU
TOTH DUE TO THE TOTH DUE TO TH	25. 10/11/20 NAME ID MORTUARY 158 IE BEST OF MY KNOWLEDGE, O THE CAUSE(S) STATED. SIGNED (Mo., Day, Year) OF ATTENDING PHYSICIAN, MED D. HORN, MD, 701 REG. FILE NO. 43. 20444 A. IMMEDIATE CAUSE (F	O5 26. S STREET ADD 26 DEL WEBB B DEATH OCCURRED AT THE FOTHER THAN CERTIFIER OCAL EXAMINER OR TRIB. W. JEFFERSON: REGISTRAR'S SIGNAT 44. INAL DISEASE OR CONDITIONAL DISEASE OR CONDITIONAL CARD I	HOUR OF DEA 32. (Type or print) AL LAW ENFORE ST., PHOE	CREMATORY, CITY A UN CITY, A ND PLACE AND TH CEMENT AUTHORITI NIX, AZ 850 GIN DEATH, (ENTER	SUN CITY, AND STATE Z. 85351 ATHOHINA AND STATE Z. 85351 AND STATE AND	ON THE AT THE 34. SIGN AND DATE S 35. PHONO STATE S THE S THE STATE S THE S TH	EMBALMER 27A. FUNERAL DI 29A. FUNERAL	NOT E REGION OF THE PROPERTY O	MBALMED person acting person acting person acting person by the person p	as such (SIG) as such (SIG) as SE(S) AND	HOUR OF J. 36. PRONOUNC 2 38. AT	DEATH OCCULED APPRICATE AP
CREMATION ERAL HOME SUNLAN TO TH DUE TO TH DU	25. 10/11/20 NAME D MORTUARY 158 E BEST OF MY KNOWLEDGE, O THE CAUSE(S) STATED. SIGNED (Mo., Day, Year) OF ATTENDING PHYSICIAN IF CERTIFIER, PHYSICIAN, MED D. HORN, MD, 701 REG. FILE NO. 43. 20444 A IMMEDIATE CAUSE (F ATHEROSCLE	STREET ADD 26 DEL WEBB B DEATH OCCURRED AT THE OCAL EXAMINER OR TRIBA W. JEFFERSON S REGISTRAR'S SIGNAT 44. A. D.	HOUR OF DEA 32. (Type or print) AL LAW ENFORE ST., PHOE	CREMATORY, CITY A UN CITY, A ND PLACE AND TH CEMENT AUTHORITI NIX, AZ 850 GIN DEATH, (ENTER	SUN CITY, AND STATE Z. 85351 ATHOHINA AND STATE Z. 85351 AND STATE AND	ON THE AT THE 34. SIGN AND DATE S 35. PHONO STATE S THE S THE STATE S THE S TH	EMBALMER 27A. FUNERAL DI 29A. FUNERAL	NOT E REGION OF THE PROPERTY O	MBALMED person acting person acting person acting person by the person p	as such (SIG) as such (SIG) as SE(S) AND	HOUR OF J. 36. PRONOUNC 2 38. AT	DEATH OCCLIFED APPRICE
CREMATION ERAL HOME SUNLAN TOTH DOUGHT DOUGH AND ADDRESS OF TOTH ADDRESS OF TOTH AND ADDRESS OF TOTH ADDRESS OF	25. 10/11/20 NAME D MORTUARY 158 E BEST OF MY KNOWLEDGE, O THE CAUSE(S) STATED. SIGNED (Mo., Day, Year) OF ATTENDING PHYSICIAN MED D. HORN, MD, 701 FRG. FILE NO. 43. 20444 A THEROSCLE B. DUE TO OR AS A CON	O5 26 STREET ADD 26 DEL WEBB B DEATH OCCURRED AT THE COTHER THAN CERTIFIER DICAL EXAMINER OR TRIBLE W. JEFFERSON PREGISTRAP'S SIGNAT 44. LINAL DISEASE OR CONDITION CROTIC CARDI DISEAUENCE OF:	HOUR OF DEA 32. (Type or print) AL LAW ENFORMST., PHOE UPE TON RESULTING OVASCUI	CEMENT AUTHORITINIX, AZ 850 GIN DEATH) (ENTER	SUN CITY, AND STATE Z. 85351 AND STATE Z. 85351 AND STATE Z. 85351 AND STATE AND	ON THE AT THE 34. SIGN AND DATE S 35. PHONO STATE S THE S THE STATE S THE S TH	EMBALMER 27A. FUNERAL DI FUNERAL DI 29A. FUNERAL DI E BASIS OF EXAN TIME, DATE AND OCTOBER OCTOBER OCTOBER OCTOBER OCTOBER AUTOI (Speci	NOT E REGION OF THE PLACE TO TH	MBALMED person acting person acting person acting person acting 2005 2005 2005 at Examiner	as such (SIGNATUS) SSIGNATUS SATE REC'D. I	HOUR OF IT	DEATH OCCULE DEATH OCCULE DEATH OCCULE DEATH DEATH DEATH DEATH DEATH APPRICA MAT INTER BETTW ONSI ANC DEATH

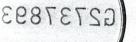
Oct 14,2005

This is a true certification of the facts on file with the OFFICE OF VITAL RECORDS, ARIZONA DEPARTMENT OF HEALTH SERVICES, PHOENIX, ARIZONA issued under the authority of A.R.S. 36-341, and by direction of:

This copy not valid unless prepared on a form displaying the State Seal and impressed with the raised seal of the issuing agency.

PATRICIA ADAMS 1.10 13

Arizona
Department of
Health Services



UNDETERMINED

SUICIDE

SUPPLEMENTARY ENTRIES

				
NOTICE OF INTENTION TO HOLD MINING CLAIMS/SITES When Recorded Return Document to: Dan Berger 13088 N 84 Lang Peoria A2 85381	BLM Date Stamp	PHOENIX. ARIZON	2012 JUN -4 F	BLM AZ STATE
Check here if this is a change of address. Telephone: 623 - 487 - 1382 E-mail Address Miner Aana @ Jahoo. Com		IZONA		OFFICE
I (We) intend to hold the claims(s) and/or site(s) listed below for the cale file a Notice of Intent to Hold in the county where the claim (s) is located Reason for filing a Notice of Intent to Hold instead of an assessment wo Maintenance fee was paid to maintain claim(s) during this assessment will or tunnel sites. Claim(s) was located during the current assessment year. BLM has deferred assessment work (attach copy of decision grant deferment including date petition was filed.)	i. ork filing (check one): nent year.		9	

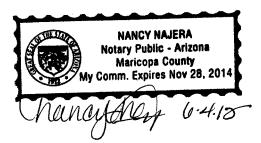
			·			
Line No.	AMC NUMBER	CLAIM/SITE NAME	COUNTY RECORDER DATA (If available)	TWP	RNG	SEC
1	352947	Ball Chip	1-26-200	12 N	1 W	5+8
2	357948	BUTT Waly	9-10-1999	12-3-N-		22+28
3				8203.0A + 5	МОюли ИлиН уполо и Ит пойч	64 x 1.25
4				108 88 kg d v	And Affice of the Control of the Con	
5						
6						
7						
8						
9						
10						

ENTERED IN CONTERRORS MCF110
Revised Jan.2006
Page 1 of 2

NOTICE OF INTENTION TO HOLD MINING CLAIMS/SITES page 2				
	BLM Date Stamp	PHOENIX. ARIZ	2012 JUN -4 P	BLM AZ STATE 0

1. State of Arizona, County of Jovani	
2.1(Name) Daniel Bergen	
2.1 (Name) Daniel Bergen 3. Reside at (Address) 13085 14 84 Lane	
City Porca County MaricopoState AZ Zip 85381 say that I am a citizen of the United States, more than eighteen years of age, that notice, subject to the provisions and penalties of 18 U.S.C. 1001 pertaining to the statements with the United States, are true and correct according to the best of my 4. Owner's name and address (If not shown in Items 1-3 above).	all of the facts set forth in this filing of false, fictitious, or fraudulent
5. Dated: 6-4-2012 Signature: Non Borgon	

Bureau of Land Management Arizona State Office www.az.blm.gov



No. of Claims: $2 \times \$10 = 20$ Check No: CASH Init. SCReceipt No.: 2582838For BLM Use Only

> Form: MCF110 Revised Jan. 2006 Page 2 of 2

	1 0	Document III. ergen Lane				
Peor		85381				
		s a change of address.				
		87-1382				
E-mail ad	dress: Mine	rdang & Yahoo. C.	om			
AFFIDAV	IT OF PERFO	RMANCE OF ANNUAL WO	DRK			
					PHO	
	-	nty of Yavapi	ss:	BLM Date		AZR
		el G Bergen		Stamp	- L	SC
3. Reside	at (Address) _	13088 N 84	Lane		PHOENIX. ARIZONA) TEO
					2 =	D OFFIC
City P	poria	County Ma	ricopa		Α 0	<u> </u>
eighteen U.S.C. 10 correct a	years of age, a 001 pertaining t ccording to the	being duly sworn, depend that all of the facts set for the filing of false, fictitious best of my knowledge, inforddress (If not shown in Items	orth in this affidavit, sub s, or fraudulent stateme rmation and belief.	oject to the provents with the Un	isions and ited States	penalties of 18
5. That I	am personally	acquainted with the mining o	claim(s). The work and	I improvements	were mad	e by and at the
expense	of the owner(s)	of said claim(s). Said conti		, listed on this d	ocument, a	are situated in the
		_ (optional) Mining District;	Yavapi	Co	unty, Arizo	na.
Line No.	AMC NUMBER	CLAIM/SITE NAME	COUNTY RECORD DATA (If available)	ER TW	P RN	NG SEC
1	352947	Ball chip	1-26-200) 12	NII	W 5+8
2	352948	BUTT Ugly	9-10-190	19 12.	2N II	W 27-128
3		5 /				
4						
5						
6						

Form: MCF108
Revised Jan. 2006
ENTERED | Presi of 2

				Date Stamp		OENIX. ARIZONA	2 JUN - 4 P 1: 0	M AZ STATE OFFIC	
7							-	m	
8									
9									
10									
7. That ance 8. That You	the following part of the work and	upon one or more of a contiguent of claims for the benefit of all, not persons were employed to persons were employed to person be any New man improvements performed were removed. Faller detect	form the work ar James Hoad im Hress fr ed, Fill	ocation work d improvem Kasars k brove Me	ents descri (15 ST ht - 1 adway:	bed he eph Fille s. Pa	erein:	Berge n hale	 :n si
	•	2 Signature: 4 Dm De	()	, f.	١.			10	
		SWORN TO before me, a Nota	ary Public, this _	<u> </u>	day of \iint	ıns	2	10 <u>1d</u>	
Notary	Public mmission Expi	res 11-21-15				Marico	Courtney Notary P pa Cour nrn. Expl		į
Arizon	u of Land Mar a State Office z.blm.gov			nims: <u>2</u> .: <u>C</u> AS H o.: <u>25</u> 8	Init		20 50		

Form: MCF108 Revised Jan. 2006 Page 2 of 2

For BLM Use Only

Receipt

LANDS/RECREATION & PLANNING ONE N CENTRAL AVE PHOENIX, AZ 85004 -2203 Phone: 602-417-9200

No:

2582838

Transaction #: 2662410
Date of Transaction: 06/04/2012

CUSTOMER:

DANIEL G BERGEN
13088 N 84TH LN
PEORIA,AZ 85381-8131 US

LINE #	QTY	DESCRIPTION	REMARKS	UNIT PRICE	TOTAL
1	1.00	LOCATABLE MINERALS / MINING CLAIMS-NOT NEW-UNADJUD,ONE AUTH NO. ONLY / MINING CLAIM MONEY RECEIVED CASES: AMC352947/\$40.00	POL, NOI, WAIVER (2)	- n/a -	40.00
	·		TOTA	L:	\$40.00

	PAYMENT INFORMATION					
1	AMOUNT:	40.00	POSTMARKED:	N/A		
•	TYPE:	CASH	RECEIVED:	06/04/2012		
	,	BERGEN, DANIEL G 13088 N 84TH LN PEORIA AZ 85381-8131 US				

REMARKS	

This receipt was generated by the automated BLM Collections and Billing System and is a paper representation of a portion of the official electronic record contained therein.

JREAU OF LAND MANAGEMEN MINING CLAIMS

Run Date/Time: 06/04/2012 02:50 PN (LIVE) Serial Register Page

Page 1 of

01 10-21-1976;090STAT0090;43USC1744 Case Type 384201: PLACER CLAIM

Claim Name: BULL CHIP

Commodity:

Case Disposition: ACTIVE

Total Acres 100.000 Serial Number AMC352947 Lead File Number AMC352947

Name & Addre	ess			Int Rel % Interest
NEWMAN GARY KASARSKIS J CARTER LAUR BERGEN LIND BERGEN DANI	AMES EN A K	13088 N 84TH LN 13088 N 84TH LN 13088 N 84TH LN 13088 N 84TH LN 13088 N 84TH LN	PEORIA, AZ 85381-8131 PEORIA, AZ 85381-8131 PEORIA, AZ 85381-8131 PEORIA, AZ 85381-8131 PEORIA, AZ 85381	CLAIMANT 0.000000 CLAIMANT 0.0000000 CLAIMANT 0.0000000 CLAIMANT 0.00000000 CLAIMANT 0.00000000
Mer Twp Rno	g Sec	Quadrant	District/Field Office	County
14 0120N 00 14 0120N 00		SE NE SE	HASSAYAMPA FO HASSAYAMPA FO	YAVAPAI YAVAPAI
Act Date	Code	Action	Action Remarks	Receipt Number
09/10/1999	403	LOCATION DATE		
12/09/1999	395	RECORDATION NOTICE RECD		
07/18/2011	682	MAINTENANCE FEE/\$140	2012	2383876
06/01/2010	682	MAINTENANCE FEE/\$140	2011	2144241
06/23/2009	582	MAINTENANCE FEE/\$125	2010	1945992
07/02/2008	582	MAINTENANCE FEE/\$125	2009	1735298
06/06/2007	582	MAINTENANCE FEE/\$125	2008	1503260
08/02/2006	582	MAINTENANCE FEE/\$125	2007	1326163
08/11/2005	582	MAINTENANCE FEE/\$125	2006	1126192
07/21/2004	582	MAINTENANCE FEE/\$125	2005	912991
07/29/2003	482	MAINTENANCE FEE/\$100	2004	720078
07/05/2002	482	MAINTENANCE FEE/\$100	2003	518929
08/14/2001	482	MAINTENANCE FEE/\$100	2002	356417
08/02/2000	482	MAINTENANCE FEE/\$100	2001	161950
12/09/1999	482	MAINTENANCE FEE/\$100	2000	
10/29/2009	399	CURABLE \$15 MAINT FEE	2010	2026409
01/26/2000	635	AMENDED LOCATION FILED		
12/09/1999	501	ACCT ADV IN LEAD FILE	AMC352947-352948;	
12/09/1999	669	LAND STATUS CHECKED		

Line Nr Remarks

JEPARTMENT OF THE INTERIOR JREAU OF LAND MANAGEMEN MINING CLAIMS

(LIVE) Serial Register Page

01 10-21-1976;090STAT0090;43USC1744 Case Type 384201: PLACER CLAIM

Run Date/Time: 06/04/2012 02:51 PN

Claim Name: BUTT-UGLY

Commodity:

Case Disposition: ACTIVE

Total Acres

Serial Number AMC352948 Lead File Number AMC352947

Page 1 of

Name & Address				Int Rel % Interest
KASARSKIS JAME CARTER LAUREN BERGEN LINDA E BERGEN DANIEL NEWMAN GARY	K	13088 N 84TH LN 13088 N 84TH LN 13088 N 84TH LN 13088 N 84TH LN 13088 N 84TH LN	PEORIA, AZ 85381-8131 PEORIA, AZ 85381-8131 PEORIA, AZ 85381-8131 PEORIA, AZ 85381 PEORIA, AZ 85381	CLAIMANT 0.000000 CLAIMANT 0.0000000 CLAIMANT 0.0000000 CLAIMANT 0.0000000 CLAIMANT 0.0000000
Mer Twp Rng		Quadrant	District/Field Office	County
14 0122N 0010 14 0122N 0010		SW SE	HASSAYAMPA FO HASSAYAMPA FO	YAVAPAI YAVAPAI
Act Date	Code	Action	Action Remarks	Receipt Number
09/10/1999	403	LOCATION DATE		
12/09/1999	395	RECORDATION NOTICE RECD		
07/18/2011	682	MAINTENANCE FEE/\$140	2012	2383876
06/01/2010	682	MAINTENANCE FEE/\$140	2011	2144241
06/23/2009	582	MAINTENANCE FEE/\$125	2010	1945992
07/02/2008	582	MAINTENANCE FEE/\$125	2009	1735298
06/06/2007	582	MAINTENANCE FEE/\$125	2008	1503260
08/02/2006	582	MAINTENANCE FEE/\$125	2007	1326163
08/11/2005	582	MAINTENANCE FEE/\$125	2006	1126192
07/21/2004	582	MAINTENANCE FEE/\$125	2005	912991
07/29/2003	482	MAINTENANCE FEE/\$100	2004	720078
07/05/2002	482	MAINTENANCE FEE/\$100	2003	518929
08/14/2001	482	MAINTENANCE FEE/\$100	2002	356417
08/02/2000	482	MAINTENANCE FEE/\$100	2001	161950
12/09/1999	482	MAINTENANCE FEE/\$100	2000	
10/29/2009	399	CURABLE \$15 MAINT FEE	2010	2026409
12/09/1999	501	ACCT ADV IN LEAD FILE	AMC352947;	
12/09/1999	669	LAND STATUS CHECKED		
Line Nr Remark	cs			

NO WARRANTY IS MADE BY BLM FOR USE OF THE DATA FOR PURPOSES NOT INTENDED BY BLM

MAINTENANCE FEE PAYMENT				
Claimant Name: Dan Bergen Address: 13088 IV 84 Lane			2	
City: <u>Peoria</u> State: <u>AZ</u> Zip: <u>85381</u>	BLM Date		8	RECE 7.87/
Telephone: 623 - 487 - 1382	Stamp	AR	~	AS I
E-mail address: Miner Dan G @ Tohoo. com		70	<i>></i>	90
Signature: Nan Bergen		3	<u>.</u>	company .
☐ Check here if this is a change of address.		-	0	ří

LINE NO.	AMC NUMBER	CLAIM/SITE NAME	COUNTY RECORDER DATA (If available)	TWP	RNG	SEC
1	352947	Bull chip				
2	352948	Bull chip Butt yaly				
3	NTERED IN	TO COMPUTER				
4	JUL 19 201	1 00 COMPUTER				
5						
6						
7						
8						
9						
10						

List additional claims on Form MCF114.

Bureau of Land Management Arizona State Office

www.blm.gov/az/

No. of Claims: $\frac{2}{2}$ x \$140 = $\frac{2}{2}$ 0.00

Check No: 2446 Init (1.4.

Receipt No.: 2383876

For BLM Use Only

Form: MCF112

Revised July 2009

This form is available from the Arizona Department of Mines and Mineral Resources and may be reproduced.

Receipt

LANDS/RECREATION & PLANNING ONE N CENTRAL AVE PHOENIX, AZ 85004 -2203

No:

2383876

Phone: 602-417-9200

Transaction #: 2458852 Date of Transaction: 07/18/2011		ENTERED INTO COMPUTER
	CUSTOMER:	JUL 19 2011 PG
DANIEL G BERGEN 13088 N 84TH LN PEORIA,AZ 85381-8131 US		

LINE #	QTY	DESCRIPTION	REMARKS	UNIT PRICE	TOTAL
1	1.00	,	MAINT FEE PYMNT (2) 2012	- n/a -	280.00
2	8.00	IAC PRODUCTS / COPIES/PLOTTERS / CASEFILE/DOCUMENT COPIES / COPIES (B/W UP TO 11X17)-\$.13/P		0.13	1.04
			TOTA	L:	\$281.04

		PAYMENT INFORMATION		
1	AMOUNT:	281.04	POSTMARKED:	N/A
	TYPE:	CHECK	RECEIVED:	07/18/2011
	CHECK NO:	2446		
		BERGEN, DANIEL G 13088 N 84TH LN PEORIA AZ 85381-8131 US		

REMARKS

This receipt was generated by the automated BLM Collections and Billing System and is a paper representation of a portion of the official electronic record contained therein.

UNITED STATES DEPARTMENT OF THE INTERIOR BUREAU OF LAND MANAGEMENT

AMC 352947

CREDIT CARD PAYMENT FOR MINING CLAIM MAINTENANCE FEE

NAME Dan	Beraen
ADDRESS _/3088	N. 844 LN.
CITY PLOVIA	STATE 42 ZIP 8538/
PHONE # (623) 4	87-1382
SEND RECEIPT TO AB SEND RECEIPT TO:	OVE ADDRESS
<u> </u>	
AMC NUMBER 35 2947	CLAIM/SITE NAME
352948	
DATE STAMP	TELEPHONE SUBMISSION - ACCURACY OF THE ABOVE INFORMATION IS THE RESPONSIBILITY OF THE CLAIMANT/OWNER
	FOR OFFICIAL USE ONLY
PHOEMIX, ARIZONA	DATE INITIALS VERIFIED
2010 JUN − I → 0:03	COUNT 2 5 280 INITIALS YMC
STWA RECEIVED SLM AZ STATE OFFICE	A 0 11/10211
UBANIBUSE ENTE	JUN 0 2 2010 88

LANDS/RECREATION & PLANNING ONE N CENTRAL AVE PHOENIX, AZ 85004 -2203 Phone:

Receipt

No:

2144241

Transaction #: 2213103

Date of Transaction: 06/01/2010

ENTERED INTO COMPUTER

CUSTOMER: DANIEL G BERGEN 13088 N 84TH LN

PEORIA,AZ 85381-8131 US

LINE #	QTY	DESCRIPTION	REMARKS	UNIT PRICE	TOTAL
1	1.00	LOCATABLE MINERALS / MINING CLAIMS-NOT NEW- UNADJUD,ONE AUTH NO. ONLY / MINING CLAIM MONEY RECEIVED CASES: AMC352947/\$280.00	MAINT 2011/2	- n/a -	280.00
			TOTA	L:	\$280.00

	PAYMENT INFORMATION							
NOTE: Iter	NOTE: Items will appear on credit card statement as "Bureau of Land Mgmt CO".							
1	AMOUNT:	280.00	POSTMARKED:	N/A				
	TYPE:	CREDIT CARD	RECEIVED:	06/01/2010				
		BERGEN, DANIEL G 13088 N 84TH LN PEORIA AZ 85381-8131 US						
	CARD NO:	XXXXXXXXXXXX5220	AUTH CODE:	608898				
	NAME ON CARD:	DAN BERGEN						
	EXPIRES:	11/2012						
	SIGNATURE:							

REMARKS	

This receipt was generated by the automated BLM Collections and Billing System and is a paper representation of a portion of the official electronic record contained therein.

UNITED STATES DEPARTMENT OF THE INTERIOR BUREAU OF LAND MANAGEMENT

	For Mining Clair W/TOxa(ARD PAYMENT In Maintenance Fee Ayn)	52947	7
NAME DAN ADDRESS 1308 CITY PEORIA PHONE # 623 - 4	BERC 8 N. 487 138	SEN STATE AZ	ZIP	CLAIMAN 85	7/OWNER	— , —
,	e address	Mailing Address):				
352947 352948	CLAIM/SI 13u 13u	IE NAME 11 Shit 1+ USIX				- -
# of Claim/Site x/5-140.00 Each \$ 30 Total Charged RECEIPT # 20264	SC(INITIALS)	DATE STAMP	PHOENIX, ARIZONA	2009 OCT 29 A 8: 43		OTERES OT302
DATE		L USE ONLY *****				
DATE	INITIALS	VERIFIED			- 1	

BUSINESS & SUPPORT SVCS DIV ONE N CENTRAL AVE SUITE 800 PHOENIX, AZ 85004 -4427

Phone: (602) 417-9200

Receipt

No:

2026409

Transaction #: 2091481
Date of Transaction: 10/29/2009

CUSTOMER: DANIEL G BERGEN
13088 N 84TH LN
PEORIA,AZ 85381-8131 US

LINE #	QTY		REMARKS	UNIT PRICE	TOTAL
1	2.00	LOCATABLE MINERALS / MINING CLAIMS-NOT NEW-UNADJUD,ONE AUTH NO. ONLY / MINING CLAIM MONEY RECEIVED CASES: AMC352947/\$15.00, AMC352948/\$15.00		- n/a -	30.00
			ТОТА	L:	\$30.00

	PAYMENT INFORMATION								
NOTE: Ite	NOTE: Items will appear on credit card statement as "Bureau of Land Mgmt CO".								
1	AMOUNT:	30.00	POSTMARKED:	N/A					
	TYPE:	CREDIT CARD	RECEIVED:	10/29/2009					
		BERGEN, DANIEL G 13088 N 84TH LN PEORIA AZ 85381-8131 US							
		XXXXXXXXXXXX4515	AUTH CODE:	968499					
,	NAME ON CARD:	DANIEL G BERGEN							
	EXPIRES:	09/2010							
	SIGNATURE:								

	<u> </u>
REMARKS	
ADDITONAL PAYMENT @ \$15.00 PER CLAIM	

This receipt was generated by the automated BLM Collections and Billing System and is a paper representation of a portion of the official electronic record contained therein.

UNITED STATES DEPARTMENT OF THE INTERIOR BUREAU OF LAND MANAGEMENT

CREDIT CARD PAYMENT For Mining Claim Maintenance Fee

THIS IS A CHANGE	OF ADDRESS			
NAME Danie ADDRESS 1308 CITY PEORI PHONE # 623 SEND RECEIPT TO	el G. Be 38 N. 844			14NT/OWNER
AMC NUMBER 352947 352948	CLAIM/SIT Bull Butt	ENAME Chip UGJ	DATE STAI	MP 280
x 125.00 Each	harged <u>SC</u> (INITIALS)		OEHIX. ARIZONA	M JUN 23 A 10: 33
	***** FOR OFFICIA			
DATE	INITIALS	VERIFIED		

JUN 2 9 2009 PAY

BUSINESS & SUPPORT SVCS DIV ONE N CENTRAL AVE SUITE 800 PHOENIX, AZ 85004 -4427

Phone: (602) 417-9200

Receipt

No:

1945992

Transaction #: 2009433
Date of Transaction: 06/24/2009

CUSTOMER: DANIEL G BERGEN
13088 N 84TH LN
PEORIA,AZ 85381-8131 US

LINE #	QTY	DESCRIPTION	REMARKS	UNIT PRICE	TOTAL
1	1.00	LOCATABLE MINERALS / MINING CLAIMS-NOT NEW-UNADJUD,ONE AUTH NO. ONLY / MINING CLAIM MONEY RECEIVED CASES: AMC352947/\$250.00	MAINT 2 (2010)	- n/a -	250.00
			TOTA	L:	\$250.00

	PAYMENT INFORMATION								
NOTE: Ite	NOTE: Items will appear on credit card statement as "Bureau of Land Mgmt CO".								
1	AMOUNT:	250.00	POSTMARKED:	N/A					
	TYPE:	CREDIT CARD	RECEIVED:	06/24/2009					
		BERGEN, DANIEL G 13088 N 84TH LN PEORIA AZ 85381-8131 US	·						
	CARD NO:	XXXXXXXXXXXX4515	AUTH CODE:	536562					
	NAME ON CARD:	DANIEL BERGEN							
	EXPIRES:	09/2010							
	SIGNATURE:								

REMARKS	

This receipt was generated by the automated BLM Collections and Billing System and is a paper representation of a portion of the official electronic record contained therein.

MAINTENANCE FEE PAYMENT		
Claimant Name: Daniel Co Bever Agent		B.
Address. 130 8X M CH N		
City: Pearia State: A2 Zip: \$538/	BLM	L.M. REC L.M. AZ S
releptione: 623-487-1382	Date	
E-mail address: MINER Dan & John Com	Stamp	TAT AR
Signature: Damol D Bergen		EIVED TATE OFF 2 P 2:
Check here if this is a change of address.		OFFI 2: 2
LINES.		ICE 29

LINE NO.	AMC NUMBER	CLAIM/SITE NAME	COUNTY RECORDER		<u> </u>	
1			DATA (If available)	TWP	RNG	SEC
1	352947	Bull chip				
2	352948	Bull chip Butt-Ugly				
3		7 /		+-+		
1	ENIERE	D INTO COMPUTER		+		
j ,	IUL 08 2008	(B				
	2000					

List additional claims on Form MCF114.

Bureau of Land Management Arizona State Office www.az.blm.gov

No. of Claims: 2	x \$125 = 25000
Check No. 2239	

Check No: 2339 Init.

Receipt No.: 17352

For BLM Use Only

Form: MCF112

This form is available from the Arizona Department of Mines and Mineral Resources and may be reproduced.

BUSINESS & SUPPORT SVCS DIV ONE N CENTRAL AVE SUITE 800 PHOENIX, AZ 85004 -4427

Phone: (602) 417-9200

Receipt

No:

1735298

Transaction #: 1792231
Date of Transaction: 07/02/2008

CUSTOMER: DANIEL BERFEN
13088 N 84TH LANE
PEORIA,AZ 85381

LINE #	QTY	DESCRIPTION	REMARKS	UNIT PRICE	TOTAL
1	1.00	LOCATABLE MINERALS / MINING CLAIMS-NOT NEW-UNADJUD,ONE AUTH NO. ONLY / MINING CLAIM MONEY RECEIVED (455) CASES: AMC352947/\$250.00	MAINT 2009 (2)	- n/a -	250.00
			TOTA	L:	\$250.00

		PAYMENT INFORMATION		
1	AMOUNT:	\$250.00	POSTMARKED:	N/A
	TYPE:	CHECK	RECEIVED:	07/02/2008
	CHECK NO:	2239		
		BERFEN, DANIEL 13088 N 84TH LANE PEORIA AZ 85381		

ll .	DEMADIZA	n	
	KEMAKK	5	i

This receipt was generated by the automated BLM Collections and Billing System and is a paper representation of a portion of the official electronic record contained therein.

AMC 352947

United States Department of the Interior Bureau of Land Management

Receipt

BUSINESS & SUPPORT SVCS DIV ONE N CENTRAL AVE SUITE 800 PHOENIX, AZ 85004 -4427

No:

1503260

PHOENIX, AZ 85004 -4427 Phone: (602) 417-9200

Transaction #: 1553554 Date of Transaction: 06/06/2007	ENTERED INTO COMPUTER
CUSTOMER: DANIEL G BERGEN 13088 N 84TH LN PEORIA,AZ 85381	JUN 2 0 2007 QS

LINE #	QTY	DESCRIPTION	REMARKS	UNIT PRICE	TOTAL
1	1.00	,	MAINT 2008/2	- n/a -	250.00
			TOTA	AL:	\$250.00

		PAYMENT INFORMATION		
1	AMOUNT:	\$250.00	POSTMARKED:	N/A
	TYPE:	CHECK	RECEIVED:	06/06/2007
	CHECK NO:	2103		
	NAME:	BERGEN, DANIEL G 13088 N 84TH LN PEORIA AZ 85381		

REMARKS	

This receipt was generated by the automated BLM Collections and Billing System and is a paper representation of a portion of the official electronic record contained therein.

			~	
MAINTENANCE FEE PAYMENT		PH0		.3
Claimant Name: Dance L G Bergen AgenT		EN S	S.	AZ REC
Address: 13088 N 8474 Lane	BLM	. A	6	STA
City: <u>Peor (4</u> State: <u>A 2</u> Zip: <u>85 381</u>	Date	ARIZONA	\triangleright	JE/E
Telephone: 623-487-1382	Stamp	NO.	<u>ب</u>	OFF
E-mail address: Miner Dan G & Tahoo, Com		D	5	OFFICE
Signature: Lanel D Bergen				
Check here if this is a change of address.				

LINE NO.	AMC NUMBER	CLAIM/SITE NAME	COUNTY RECORDER DATA (If available)	TWP	RNG	SEC
1	352947	Bullchip				
2	352948	Bull Chip Butt ugly				
3		3 /				
4						
5						
6	, x					
7						
8						
9						
10						

List additional claims on Form MCF114.

Bureau of Land Management Arizona State Office www.az.blm.gov No. of Claims: $2 \times $125 = 250$

Check No: 2103 Init. +MC

Receipt No.: 1503260

For BLM Use Only

Form: MCF112 Revised July 2005

This form is available from the Arizona Department of Mines and Mineral Resources and may be reproduced.

Phone: (602) 417-9200

BUSINESS & SUPPORT SVCS DIV ONE N CENTRAL AVE PHOENIX, AZ 85004 -2203

Receipt

No:

1326163

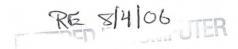
Transaction #: 1371113 Amc Date of Transaction: 08/02/2006 CUSTOMER: DANIEL BERGEN 13088 N 84TH LN PEORIA, AZ 85381

LINE #	QTY	DESCRIPTION	REMARKS	UNIT PRICE	TOTAL
1	1.00	,	MAINT 2007/2	- n/a -	250.00
			TOTAI	J:	\$250.00

	g to	PAYMENT INFORMATION		
1	AMOUNT:	\$250.00	POSTMARKED:	N/A
	TYPE:	CHECK	RECEIVED:	08/02/2006
	CHECK NO:	2067		
		BERGEN, DANIEL 13088 N 84TH LN PEORIA AZ 85381		

	REMARKS	
*		

This receipt was generated by the automated BLM Collections and Billing System and is a paper representation of a portion of the official electronic record contained therein.



			_	000
MAINTENANCE FEE PAYMENT		70	8	i
Claimant Name: Daniel G Bergen AgenT Address: 13088 N 801 Lane City: Provid State: AZ Zip: 85381	BLM Date Stamp	HOENIX, ARIZONA	b AUG -2 A 10: 48	M. AZ STATE OFFICE
☐ Check here if this is a change of address.				

LINE NO.	AMC NUMBER	CLAIM/SITE NAME	COUNTY RECORDER DATA (If available)	TWP	RNG	SEC
1	352947 352948	Bull chip				
2	352948	Bull chip But - ugly				
3						
4						
5						
6				+ +		
7				1		
8						
9						
10						

List additional claims on Form MCF114.

Bureau of Land Management Arizona State Office www.az.blm.gov No. of Claims: $\frac{1}{2} \times \$125 = \frac{250}{2}$

Check No: 2067 Init.

Receipt No.: 1326163

For BLM Use Only

Form: MCF112

Revised July 2005
This form is available from the **Arizona Department of Mines and Mineral Resources** and may be reproduced.

ENTERED IN COMPUTER 8/4/06 RE

BUSINESS & SUPPORT SVCS DIV 222 N CENTRAL AVE PHOENIX, AZ 85004 -2203 Phone: (602) 417-9200

Receipt No: 1126192

Transaction #: 1165174

Date of Transaction: 08/11/2005

AMC 352947 CUSTOMER: DANIEL G BERGEN

13088 N 84TH LN PEORIA, AZ 85381

LINE #	QTY DESCRIPTION		REMARKS	UNIT PRICE	TOTAL	
1	1.00	LOCATABLE MINERALS / MINING CLAIMS-NOT NEW-UNADJUD,ONE AUTH NO. ONLY / MINING CLAIM MONEY RECEIVED (455) CASES: AMC352947/\$250.00	MAINT 2006 - 2 - n/a		- 250.00	
			TOTA	L: \$	250.00	

		PAYMENT INFORMATION	NC	
1	AMOUNT:	\$250.00	POSTMARKED:	N/A
	TYPE:	CHECK	RECEIVED:	08/11/2005
	CHECK NO:	7045		
		BERGEN, DANIEL G 13088 N 84TH LN PEORIA AZ 85381		

REMARKS

This receipt was generated by the automated BLM Collections and Billing System and is a paper representation of a portion of the official electronic record contained therein.



MAINTENANCE FEE PAYMENT		 		
Claimant Name: NANIEL G. BERGEN, ACENT Address: 13088 N 84 LANE City: PEORIA State: 12 Zip: 85381	BLM Date	PHOEŅIX,	2005 AUG 1	B.L.M. AZ S
Telephone: 623-487-1382	Stamp	ARI	_	EIVED TATE
E-mail address: Minerdang & yahoo.com Signature: Seige Check here if this is a change of address.		ZONA	۱۱۱ د ال	OFFICE

LINE NO:	AMC NUMBER	CLAIM/SITE NAME	COUNTY RECORDER DATA (If available)	TWP	RNG	SEC
1	352747	BULLCHIP				Section of the sectio
2	352947 352948	BULLCHIP BUTT-UGLY				·
3		/				
4						·
5						
6			,			
7					,	
8						
9						·
10			·			

List additional claims on Form MCF114.

Bureau of Land Management Arizona State Office www.az.blm.gov

No. of Clair	ns:	x \$125 = 250.00
· C1 1 3 7	7011	

Check No: <u>1045</u> Init. _

Receipt No.: ___

For BLM Use Only

Form: MCF112

Revised July 2005

This form is available from the Arizona Department of Mines and Mineral Resources and may be reproduced.

MAINTENANCE FEE PAYMENT				
Claimant Name: NANIEL G. BERGEN, ACENT Address: 13088 N 84 LANE City: PEORIA State: AZZip: 85381	BLM	PHOEN	2005 AUG	B.L.M. A.
Telephone: 623-487-1382	Date Stamp	IIX. AI	_	ECEIN Z STA
E-mail address: miserdang @ yahoo. com		0ZI\	\triangleright	
Signature: Kinda Berger		MA	=	0FF1
☐ Check here if this is a change of address.		 	<u> </u>	<u></u>

LINE NO:	AMC NUMBER	CLAIM/SITE NAME	COUNTY RECORDER DATA (If available)	TWP	RNG	SEC
1	352747	BULLCHIP		· · · · · · · · · · · · · · · · · · ·	5 (5.00 um 99 (9.05)	
2	352948	BULLCHIP BUTT-UGLY				·
3		,				
4						
5						
6						
7						
8						
9						·
10						

List additional claims on Form MCF114.

Bureau of Land Management Arizona State Office www.az.bim.gov

No. of Claims: _	_2	x \$	125 = 2	50.00
Check No: 70				
Receipt No.				

For BLM Use Only

Form: MCF112 Revised July 2005

This form is available from the Arizona Department of Mines and Mineral Resources and may be reproduced.



MAINTENANCE FEE PAYMENT

BUREAU OF LAND MANAGEMENT 222 N CENTRAL AVENUE PHOENIX, AZ 85004 602-417-9200 www.az.blm.gov

Mining Claim Maintenance Fee Payment of \$125 per claim/site is due on or before September 1, 20<u>05</u>, in lieu of assessment work for the upcoming assessment year beginning September 1 of the year noted above.

B.L.M. AZ STATE OFFICE

2004 JUL 21 P 2: 48

PHOENIX, ARIZONAP

Stamp

BLM Date

AMC NUMBER	CLAIM/SITE NAME	COUNTY RECORDER DATA	SEC	TWP	RNG
352947	BULLCHIP				
352947 352948	BULLCHIP BUTT LEGLY				
	,				

List additional claims on the reverse side of this form. Check here if this is a change of address. CLAIMANT NAME: DANIEL G. BERGEN (AGENT) ADDRESS: 13088 N-84 LN CITY: PEORIA STATE: AZ ZIP: 8538/	Receipt No: 912991 VERIFIED BY:
PHONE: 623-487-1382	FOR BLM USE ONLY PB 9/2/04
SIGNATURE: Sinda Berger	

Claimant or agent must sign to record with the County.

TEREDEXPITES December 51 200 EN

AZ-3850-2 (July 2004)

AMC NUMBER	CLAIM/SITE NAME		COUNTY R	ECOR	DER	SEC	TWP	RNG
			DATA					
			·					
	·				···			
						*	-	
identified on all instru	August 30, 1994) requi ments to be recorded or	r filed.						shall be
City:	State:		Zip:	[]	Change of	address		
Name:		_Address:						
City:	State:		Zip:	[]	Change of	address		
Name:		_Address:			· · · · · · · · · · · · · · · · · · ·			
City:	State:		Zip:	[]	Change of	address		
Name:		_ Address:						
City:	State:		Zip:	[]	Change of	address		
Name:		_ Address:						
City:	State:	· 	Zip:	[]	Change of	address		

PRIVACY ACT STATEMENT – This information is being collected pursuant to 30 U.S.C. 28, 43 CFR 3833.2, and ARS 27-208 in compliance with the laws of the USDI, Bureau of Land Management, and the State of Arizona. The purpose of this collection is to facilitate processing of claims or applications. This form is covered by Privacy Act Notice #INTERIOR/LLM -32 and is subject to the routine uses stated in that notice. Privacy Act Notice #INTERIOR/LLM-32 is available at the BLM Arizona State Office. This form may be locally reproduced.

FORM APPROVED OMB NO. 1004-0114 Expires: December 31, 2006

United States Department of the Interior Bureau of Land Management

BUSINESS & SUPPORT SVCS DIV 222 N CENTRAL AVE PHOENIX, AZ 85004 -2203

Phone: (602) 417-9200

Receipt
No: 912991

Transaction #: 946878

Date of Transaction: 07/21/2004

CUSTOMER: DANIEL G BERGEN


13088 N 84TH LN PEORIA,AZ 85381

LINE#	QTY	DESCRIPTION	REMARKS	UNIT PRICE	TOTAL
1	1.00	LOCATABLE MINERALS / MINING CLAIMS-NOT NEW-UNADJUD,ONE AUTH NO. ONLY / MINING CLAIM MONEY RECEIVED (455) CASES: AMC352947/\$250.00	MAINT 2005/2	- n/a -	250.00
			TOT	AL:	\$250.00

		PAYMENT INFORMAT	ΓΙΟΝ	
1	AMOUNT:	\$250.00	POSTMARKED:	N/A
	TYPE:	CHECK	RECEIVED:	07/21/2004
	CHECK NO:	6887		
		BERGEN, DANIEL G 13088 N 84TH LN PEORIA AZ 85381		

REMARKS

This receipt was generated by the automated BLM Collections and Billing System and is a paper representation of a portion of the official electronic record contained therein.



MAINTENANCE FEE PAYMENT

Mining Claim Maintenance Fee Payment of \$100 per claim or site is due on or before September 4, 20 63, in lieu of assessment work for the upcoming assessment year beginning September 1 of the year noted above.

BUREAU OF LAND MANAGEMENT ARIZONA STATE OFFICE 222 NORTH CENTRAL AVENUE PHOENIX, AZ 85004 602-417-9200

FOR BLM USE ONLY NO. OF CLAIMS: X \$100 = \$ 200.00 RECEIPT NO.: 120078 CHECK NO.: 669/ INIT: 100	

www.az.blm.gov	INIT: ////C	1.00
BLM SERIAL NUMBERS	NAME OF CLAIMS/SITES	COUNTY BOOK/DOCKET & PAGE OR FEE NUMBER
1. AMC 352947	BULLCHIP	
 AMC <u>352947</u> AMC <u>352948</u> 	BUTT UGLY	
3. AMC	Nati ach	
4. AMC		
5. AMC		
6. AMC		
7. AMC		
8. AMC		
9. AMC		
10. AMC		
List additional claims on the reverse side of	f this form.	
CHECK HERE IF THIS IS	A CHANGE OF ADDRESS	3
CLAIMANT'S NAME: DANIEL G. BE	ENE -11 (NO CXIT)	
ADDRESS: 13088 N. 8414 L	AGEN (AGENT)	
CITY: PEORIA STATE:	13 71D 8=201	
PHONE: 623-487-1387	ZIP: 0538/	
1012. 100 1 1 1 1 1 1 1 1 1 1 1 1 1 1 1 1 1		V107
Signature: Signature Dos al	7 4	PHOEMIX, ARIZONA
To record with the County, one claimant or	an	1003 AMA 59 3 EA G: WHE
agent must sign.	2003 758	7003 III 20 C 1111 EUQ
ENTERED INTO	COMPUTER	B.L.M. AZ STATE OFFICE

ADDRESS	S:		
STATE:	ZIP:	IS THIS A NEW ADDRESS	
ADDRESS	:		
STATE:	ZIP:	IS THIS A NEW ADDRESS	
ADDRES	S:		
STATE:	ZIP:	IS THIS A NEW ADDRESS	
ADDRES	S:		
STATE:	ZIP:	IS THIS A NEW ADDRESS	
ADDRES	S:		
STATE:	ZIP:	IS THIS A NEW ADDRESS	
ADDRES	S:		
STATE:	ZIP:	IS THIS A NEW ADDRESS	
ADDRES	SS:		
STATE:	ZIP:	IS THIS A NEW ADDRESS	
ADDRES	SS:		
		IS THIS A NEW ADDRESS	



United States Department of the Interior Bureau of Land Management

BUSINESS & SUPPORT SVCS DIV 222 N CENTRAL AVE PHOENIX, AZ 85004 -2203 Phone: (602) 417-9200

	Receipt	
No:	720078	

Transaction #: 749262

Date of Transaction: 07/29/2003

CUSTOMER: DANIEL G BERGEN

13088 N 84TH LN PEORIA,AZ 85381

LINE#	QTY	DESCRIPTION	REMARKS	UNIT PRICE	TOTAL
1	1.00	LOCATABLE MINERALS / MINING CLAIMS-NOT NEW-UNADJUD,ONE AUTH NO. ONLY / MINING CLAIM MONEY RECEIVED (455) CASES: AMC352947/\$200.00	MAINT 2004 (2)	- n/a -	200.00
			TOI	'AL:	\$200.00

1	AMOUNT:	\$200.00	POSTMARKED:	N/A
	TYPE:	CHECK	RECEIVED:	07/29/2003
	CHECK NO:	6691		
		BERGEN, DANIEL G 13088 N 84TH LN PEORIA AZ 85381		

REMARKS	

This receipt was generated by the automated BLM Collections and Billing System and is a paper representation of a portion of the official electronic record contained therein.

1 of 1

Receipt No. 5/8929 Trans No. 542754	LEAD FILE #'S
Trans No. 541754	Ame 352947
AMC Number Code Amount	AMC Number Code Amount
352947-352948 481 200.00	
TOTAL: \$ 10000	TOTAL:
Date of Doc 1502	Date Entered:
Date of Rec't 715/02	Date Verified: 1/24/02 9B
Amount Rec'd 200.00	Sent to Accts: 7/24/02
Amount Earned 200-00	Date Earned:
480 POL 481 NOI	NOTES:
482 MAINT 396 TRANS 635 AMEND	

MAINTENANCE FEE PAYMENT

Mining Claim Maintenance Fee Payment of \$100 per claim or site is due on or before September 1, 200 1, in lieu of assessment work for the upcoming assessment year beginning September 1 of the year noted above.

BUREAU OF LAND MANAGEMENT ARIZONA STATE OFFICE 222 NORTH CENTRAL AVENUE PHOENIX, AZ 85004 602-417-9200 www.az.blm.gov

NO. OF CLAIMS: RECEIRT NO.: INIT:	FOR BLM USE ONLY X \$100 = \$ CHECK NO.:	200.P- 6375

The claims are situated in YAVAPA/	County, Arizona.			
BLM SERIAL NUMBERS	NAMES OF CLAIMS OR SITES			
AMC THRU AMC	NAME:			
COUNTY BOOK/DOCKET,	PAGE OR FEE NO:			
AMC THRU AMC	NAME:			
COUNTY BOOK/DOCKET,	PAGE OR FEE NO:			
	NUMBERS LIST SEPARATELY BELOW			
BLM SERIAL NAME OF CLAIMS/SIT NUMBERS	CO/BOOK DOCKET & PAGE OR FEE NUMBER			
AMC 352947 BULLETIE				
AMC352948 BUTT UGL	<u> </u>			
AMC				
AMC				
List additional claims on the reverse side of this form.				
CLAIMANT'S NAME: DANIEL G. BERGEN (AGENT) ADDRESS: 13088 N.84th LANE CITY: PEORIA STATE: AZ ZIP: 8538/				
PHONE: 623-487-1382				
Check here if this is a change of address				

PHOENIX, ARIZONA

5005 7NF -2 D 1: 53

B.L.M. AZ STATE OFFICE

BLM SERIAL NUMBERS	NAM ——AII	MS/SITES	O/BOOK DOCKE PAGE OR FEE NU	
AMC				
AMC	<u> </u>			
AMC				
43 CFR 3833.0-5(e) (at the names of all of th	ne owners and their current addresses	shall be
			uon, 43 OFA Subpart 3833.	
			IS THIS A NEW ADDRESS	
			IO THIS ATTENTION	_
NAME:		ADDRESS:		
CITY:	STATE:	ZIP:	IS THIS A NEW ADDRESS	
NAME:		ADDRESS:		
			IS THIS A NEW ADDRESS	
IAME:		ADDRESS		
	STATE:	ZIP:	IS THIS A NEW ADDRESS	
Signature:	/ . //			
	la Ocraen inty, one claimant of an			

DATE ENTERED INTO COMPUTER: 71002
INITIALS: VERIFIED:

United States Department of the Interior Bureau of Land Management

BUSINESS & SUPPORT SVCS DIV 222 N CENTRAL AVE PHOENIX, AZ 85004 -2203 Phone: (602) 417-9200

	Receipt	
No:	518929	

Transaction #: 542754

Date of Transaction: 07/05/2002

CUSTOMER: DANIEL G BERGEN 13088 N 84TH LN PEORIA, AZ 85381

LINE #	QTY	DESCRIPTION	REMARKS	UNIT PRICE	TOTAL
1	1.00	LOCATABLE MINERALS / MINING CLAIMS-NOT NEW-UNADJUD,ONE AUTH NO. ONLY / MINING CLAIM MONEY RECEIVED (455) CASES: AMC352947/\$200.00	MAINT 2003 (2)	- n/a -	200.00
	***************************************		TOTAL	: \$	200.00

		PAYMENT INFORMATION		£
1	AMOUNT:	\$200.00	POSTMARKED:	N/A
	TYPE:	CHECK	RECEIVED:	07/05/2002
	CHECK NO:	6375		
		BERGEN, DANIEL G 13088 N 84TH LN PEORIA AZ 85381		

REMARKS	

This receipt was generated by the automated BLM Collections and Billing System and is a paper representation of a portion of the official electronic record contained therein.

		352947	
AMC Number			
3とりの11~13年			mour
352947-352948 4	82 200.02		

	_		
			.:
		: 20	
OTAL:	s 1000	TOTAL	
	7000	TOTAL	
Date of Doc 8/4/2001	· ·	Date Entered: 91820011	
Date of Rect 814/201		Date Verified: 10-01-01	
Amount Rec'd 200.00		Sent to Accts: 10-01-01 KM	
Amount Earned		Date Earned:	
		odie Eurned:	
480 POL 481 NOI		NOTES:	
482 MAINT			
396 TRANS 635 AMEND	,		

LEAD FILE #'S

Trans No. 37470



United States Department of the Interior Bureau of Land Management

BUSINESS & SUPPORT SVCS DIV 222 N CENTRAL AVE PHOENIX, AZ 85004 -2203 Phone: (602) 417-9200

	Receipt	
No:	356417	

Transaction #: 374706

Date of Transaction: 08/14/2001

CUSTOMER: DANIEL G BERGEN

DANIEL G BERGEN 13088 N. 84TH LN. PEORIA,AZ 85381

LINE #	QTY	COMMODITY / SUBJECT / ACTION / PRODUCT	REMARKS	UNIT PRICE	TOTAL
1	1.00	LOCATABLE MINERALS / MINING CLAIMS-NOT NEW-UNADJUD,ONE AUTH NO. ONLY / MINING CLAIM MONEY RECEIVED (455)	MAINT FEES 2002 (2)	- n/a -	\$200.00
			2002 (2)	VOTAL.	

		PAYMENT INFORMA	ATION
1	AMOUNT:	\$200.00	POSTMARKED: N/A
ananananan	TYPE:	CHECK	RECEIVED: 08/14/20
	CHECK NO:	0: 6273	
		BERGEN, DANIEL G 13088 N. 84TH LN. PEORIA AZ 85381	

REMARKS	

CASE SERIAL NUMBER INFORMATION			
TRNS#	LINE#	CASES	
374706	1	AMC352947/\$200.00	

This receipt was generated by the automated BLM Collections and Billings System and is a paper representation of a portion of the official electronic record contained therein.

MAINTENANCE FEE PAYMENT Sept. 01,2007

\$100.00 MAINTENANCE FEE PAYMENT DUE ON OR BEFORE AUGUST 31, 19
IN LIEU OF ASSESSMENT WORK FOR THE UPCOMING ASSESSMENT
YEAR BEGINNING SEPTEMBER 1 OF THE YEAR NOTED ABOVE.

BUREAU OF LAND MANAGEMENT ARIZONA STATE OFFICE 222 NORTH CENTRAL AVENUE PHOENIX, AZ 85004-2003

FOR OFFICIAL USE ONLY

PENTERED INTO COMPUTER:

PHOENIX, AZ 85004-2003	COUNT: 2 \$ 200. O INT: E
THE CLAIMS ARE SITUATED IN YAVAPA! COUNTY, ARIZE	ONA.
DIA CENTIL AND AND A	CLAIMS OR SITES
A MCTHRU A MC, PAGE(S) OR FEE NO(S	5)
A MCTHRU A MC, PAGE(S) OR FEE NO(S	5)
(OR) IF NOT CONSECUTIVE NUMBERS LIST SEPARATELY BELO	
BLM SERIAL NUMBERS NAME OF CLAIMS/SITES A MC 352947 BLULCNIP	COUNTY BOOK/DOCKET & PAGE OR FEE NUMBER
AMC 352948 BUTT UGLY	
A MC	
CLAIMANT'S NAME: DANIEL G. BERGEN (ASENT)
ADDRESS: 13088 N. 84 LANE CITY: P	EORIA STATE: AZ
	2-1382 AND 18538 NO
SIGNATURE: Londa Desgrow RECORD WITH THE COUNTY, ONE CLAIMANT OR THE AGENT MUST SIGN	TIME STAMP HI SAN 1002
JST ALL ADDITIONAL OWNERS ON REVERSE SIDE OF THIS FORM	B.L.M. STATE OFFICE

43 CFR 3833.0-5(e) (August 30, 1994) REQUIRES THAT THE NAMES OF ALL OF THE OWNERS AND THEIR CURRENT ADDRESSES SHALL BE IDENTIFIED ON ALL INSTRUMENTS REQUIRED TO BE RECORDED OR FILED BY THE REGULATIONS, 43 CFR SUBPART 3833.

ADDRESS:		CITY	
ADDRESS: CHECK HERE IF THIS CHANGE OF ADDRESS	PHONE: (CITT:	STATE:
CHANGE OF ADDRESS			
	•		
CLAIMANT'S NAME:			
ADDRESS:		CITY:	STATE.
ADDRESS: CHECK HERE IF THIS	PHONE: ()	ZIP:
CHANGE OF ADDRESS			
CLAIMANT'S NAME:		Olmy	
ADDRESS: CHECK HERE IF THIS CHANGE OF ADDRESS	DUONE. (CITY:	STATE:
CHANGE OF ADDRESS	PHONE: (ZIP:I
			·
CLAIMANT'S NAME:			
VDDKF22:		CITY·	CTATE.
CHECK HERE IF THIS	PHONE: ()	ZIP:
CHANGE OF ADDRESS			•
•			
•			
CLAIMANT'S NAME:			
MUDICUS.		(I I Y Y	CTATE.
CHECK HEKE IF 1012	PHONE: ()	ZIP: IS
CHANGE OF ADDRESS			
•			
CLAIMANT'S NAME:			
ADDRESS		CITY:	STATE:
CHECK HEKE IF IMIS	PHONE: ()	ZIP:IS
CHANGE OF ADDRESS			
			
CLAIMANT'S NAME:			
NDDRESS	·	_ CITY:	STATE:
CHECK HERE IF 1HIS	PHONE: ()	ZIP:IS
CHANGE OF ADDRESS			
			•.
•			
•		·.	
CLAIMANT'S NAME:			
ADDRESS: CHECK HERE IF THIS		_ CITY:	STATE:
CHECK HERE IF THIS	PHONE: ()	ZIP:IS
THE CHARLE THE ADDRESS			

AZ-1274-4 (June 1987)

DEPARTMENT OF THE INTERIOR BUREAU OF LAND MANAGEMENT ARIZONA STATE OFFICE

EXAMINATION OF CASE FILE

A SEPARATE FORM MUST BE COMPLETED FOR EACH LEAD SERIAL NUMBER:

SERIAL NUMBER	TYPE OF CASE
AMC 352 947	MINING CLAIM
WARNINGS RELATIVE TO TITLE 18 U.S.C. 1001 AN EXAMINE THE CASE RECORD BEARING THE ABOVE OR ALTER THE CONTENTS OF THIS FILE REMOVE THE FILE FROM THE ROOM DESIGNATES	VE SERIAL NUMBER OR NAME. I AGREE NOT TO LE IN ANY MANNER WHATSOEVER AND NOT TO
NAME: JACK ENGENCEIT	DATE: 8/23/00
ADDRESS: 15629	5 /7 tus,
PIASE PRINT INC	AZ 85048

- WARNING -

Title 18 U.S. Code 1001. Statements or entries generally

Whoever, in any manner within the jurisdiction of any department or agency of the United States knowingly and willfully falsifies, conceals or covers up by any trick, scheme, or a device a material fact, or makes any false, fictitious or fraudulent statements or representations, or makes or uses any false writing or document knowing the same to contain any false, fictitious or fraudulent statement or entry, shall be fined not more than \$10,000 or imprisoned not more than five years, or both.

- Warning -

Title 18 U.S. Code 2071. Concealment, removal or mutilation generally

Whoever, willfully and unlawfully conceals, removes, mutilates, obilerates, or destroys, or attempts to do so, or, with intent to do so takes and carries away any record, proceeding, map book, paper, document, or other thing, filed or deposited with any clerk or officer of any court of the United States, or in any public office, or with any judicial or public officer of the United States, shall be fined not more than \$2,000 or imprisoned not more than three years.

Receipt #: \\\\\\\\\\\\\\\\\\\\\\\\\\\\\\\\\\\			Lead #: 352947			
Amount Received:	2					
Date: 822000		_				
Transaction #:	16	_				
AMC#	Code	\$\$\$\$\$	AMC#	Code	\$\$\$\$\$	
351947-351948	4/82	20000				
					-	
	Total:	20000				
490 DOY 07	Total.	0.00	Entered: 8/4/9) Pate		
480\$5 481\$5			/ D	ate		
482Maint\$100			Verified: 8700	ate		
396\$5						
635\$5			Sent to Accounts:	ate		
379Refund			Earned by Accounts:			
				ate		

MAINTENANCE FEE PAYMENT

IN LIEU OF ASSESSMENT WORK FOR THE UPCOMING ASSESSMENT YEAR BEGINNING SEPTEMBER 1 OF THE YEAR NOTED ABOVE. \$100.00 MAINTENANCE FEE PAYMENT DUE ON OR BEFORE

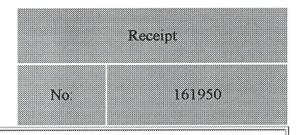
Bureau Of Land Management Arizona State Office 222 North Central Avenue Phoenix, AZ. 85004-2203	D.
THE CLAIMS ARE SITUATED IN YOUR COUNTY, FOR OFFICIAL INTERIORAL.	\$ <u>200.</u> INT: <u>Ka</u> USE ONLY
SLM SERIAL NUMBERS NAMES OF CLAIMS OR SI	TES
MCTHRU A MC	
COUNTY BOOK/DOCKET, PAGE(S) OR FEE NO(S)	
MCTHRU A MC	
COUNTY BOOK/DOCKET, PAGE(S) OR FEE NO(S)	
OR) IF NOT CONSECUTIVE NUMBERS LIST SEPARATELY BELOW:	COUNTY
BLM SERIAL NUMBERS NAME OF CLAIMS/SITES	BOOK/DOCKET & PAGE OR FEE NUMBER
AMC 352 947 Ball Chip	
AMC 35 x 948 Butt Ugly	
A MC	
CLAIMANT'S NAME: Daniel G. Bergen (agent)	
ADDRESS: 13088 No 84 Lane CITY: Peoria	STATE: AZ
CHECK HERE IF THIS PHONE: 623) 487-138 IS A CHANGE OF ADDRESS	2 VNOZIP: \$5.3.8.1
SIGNATURE: Daniel G Bergen (Closent) TO RECORD WITH THE COUNTY, ONE CLAIMANTED THE AGENT MUST SIGN	LIMESIUMI, S- DUA 000S
LIST ALL ADDITIONAL OWNERS ON REVERSE SIDE OF THIS FORM	B'F'W' YE CAMES OEEICE Beggelaeed
FOR OFFICIAL USE ONLY	Market es and
ENTERED INTO COMPUTER: 8/4/00 AS VERIFIED	

43 CFR 3833.0-5(e) (August 30, 1994) REQUIRES THAT THE NAMES OF ALL OF THE OWNERS AND THEIR CURRENT ADDRESSES SHALL BE IDENTIFIED ON ALL INSTRUMENTS REQUIRED TO BE RECORDED OR FILED BY THE REGULATIONS, 43 CFR SUBPART 3833.

CLA	IMANT'S NAME:			
	PRESS:			
	CHECK HERE IF THIS IS CHANGE OF ADDRESS	,	•	
CLA	IMANT'S NAME:			
	RESS:			
	CHECK HERE IF THIS IS CHANGE OF ADDRESS			
CLA	MANT'S NAME:			
	RESS:	•		
	CHECK HERE IF THIS IS CHANGE OF ADDRESS	•		
CLA	MANT'S NAME:			
	RESS:			STATE:
	CHECK HERE IF THIS IS CHANGE OF ADDRESS	·)		
CLAI	MANT'S NAME:	•		
	RESS:			STATE.
	CHECK HERE IF THIS IS CHANGE OF ADDRESS			
CLAI	MANT'S NAME:		·	
	RESS:			STATE:
	CHECK HERE IF THIS IS CHANGE OF ADDRESS			
CLAI	MANT'S NAME:		•	
	RESS:			STATE:
	CHECK HERE IF THIS IS CHANGE OF ADDRESS			

United States Department of the Interior Bureau of Land Management

BUSINESS & SUPPORT SVCS DIV 222 N CENTRAL AVE PHOENIX, AZ 85004 -2203 Phone: (602) 417-9200



Transaction #: 174946

Date of Transaction: 08/02/2000

LINE #	QTY	COMMODITY / SUBJECT / ACTION / PRODUCT	REMARKS	UNIT PRICE	TOTAL	
1	1	LOCATABLE MINERALS / MINING CLAIMS-ACCOUNTS/UNADJUDICATED / MINING CLAIM MONEY RECEIVED (455)	MAINT 2001(2)	- n/a -	\$200.00	
	TOTAL: \$200.00					

		PAYMENT INFORMAT	TION	
1	AMOUNT.	\$200.00	POSTMARKED:	N/A
	TYPE:	CHECK	RECEIVED:	08/02/2000
	CHECK NO.	6071		
		BERGEN, DANIEL G 13088 N. 84TH LN. PEORIA AZ 85381		

KEMAKKS	
{	
	38
	31
	31

CASE SERIAL NUMBER INFORMATION					
TRNS#	LINE#	CASES			
174946	1	AMC352947			

This receipt was generated by the automated BLM Collections and Billings System and is a paper representation of a portion of the official electronic record contained therein.

I, bory Newmon, do hereby authorize An Bergen to Sign on my behalf for the following two gold mining claims: But ugly Ama 352948 and Bull Chip Anc 352947 This was Signed before me by Gary Newman on December 27th 1999 JOY TRUJILLO NOTARY PUBLIC STATE OF NEW MEXICO My commission expires 1518002 Joy Loury 3th 2002



(t) ecember 31, 1999

Lauren W. Carter 6001 W. Avalon Dr. Phoenix, AZ 85033

Dear BLM,

I Lauren W. Carter, do hereby give Dan Bergen Power of Agent to sign for me in regard to the following 2 mining claims,


AMC# 352947 - Bull Chip on Turkey Creek AMC# 352948 - Butt Ugly on Big Bug Creek

The Power of Agent is effective through September 11, 2001.

Scincerely,

accent W. Carler

Lauren W. Carter





Jim Kasarskis 10066 E. Friess Dr. Scottsdale, AZ. 85260

Dear BLM,

I, James Kasarskis, do hereby give Dan Bergen Power of Agent to sign for me in regard to the following 2 mineral claims:

AMC# 352947 – Bull Chip on Turkey Creek AMC# 352948 – Butt Ugly on Big Bug Creek

The Power of Agent is effective through September 11, 2001. If there are any questions, please contact me at (480) 391-1883.

Sincerely

Jim Kasarskis

STATEOFAHIZONA COUNTY OF MARICOPA

ano Chasas

This instrument was acknowledged before me this & day of lecentry, 19 42, by James Kasass

In witness whereof I herewith set my hand and official seal



December 27, 1999.

Linda Bergen 13088 N. 84th Lane Peoria, AZ 85381

Dear BLM,

I, Linda Bergen, do hereby give Dan Bergen Power of Agent to sign for me in regard to the following 2 mineral claims:

AMC#352947 - Bull Chip on Turkey Creek AMC#352948 - Butt Ugly on Big Bug Creek

The Power of Agent is effective through September 11, 2001.

Sincerely,

Linda K. Bergen

STATE OF ARIZONA COUNTY OF MARICOPA SS.

This instrument was acknowledged before me this day

In witness whereof I herewith set my hand and official seal.

Many Chan, NOTARY PUBLI

My Commission Expires

MARY E. BURNS
Notary Public State of Arizona
Maricopa County

My Comm. Expires 12-30-2002

PHOENIX, ARIZONA

NOTICE!!

These documents have been scanned! Do not place un-scanned documents beneath this notice! Do not remove this notice from this file!

> GPO Jacket No. 560-102 Print Order 61540 Rise Business Services, LLC Job=AZ15 7/11/2019



Box Number = AZ15156



Claim Begin-End: AMC352947-AMC352948

5 Miscellaneous



NO DOCUMENTS FOUND

NO DOCUMENTS FOUND
NO DOCUMENTS FOUND

NOTICE!!

These documents have been scanned!

Do not place un-scanned documents beneath this notice! Do not remove this notice from this file!

> GPO Jacket No. 560-102 Print Order 61540 Rise Business Services, LLC Job=AZ15 7/11/2019



Box Number = AZ15156



Claim Begin-End: AMC352947-AMC352948

6 Location Notices-Amendments and Supporting Documents

When recorded, mail to: Bergen City/State/Zip Peoria Arizona 85381 Space above this line for Recorder's use NOTICE OF MINING CLAIM 1. TYPE OF NOTICE: Location X Amendment Relocation 2. TYPE OF CLAIM: Placer Lode 3. The name and address of the locator is Name: DanielBergen, Linda Bergen, Gary Neuman, James Kesarskis, Lauren Carter City/Sate/Zip Peoria, Arizona 4. The name of the claim is Bull 5. The date of the location is 5ept 6. The claim is 5280 feet long and feet wide. The distance from the location monument to each end of the claim is feet in a direction and feet in a direction 7. The general course of the claim is from the ____ North to the 8. The location of the claim is in Section _ _, Township /2 N , Range / W Gila and Salt River Base and Meridian, Groom Creek _____ County, State of ___Arizona 9. If amending or relocating, the previous claim name was $B u \parallel$ recorded in Docket(Book) 502 Mining District, YavaPa County, State of Arizona 10. The location of the claim with reference to a natural object or permanent monument is: E25E14SE14 of section 5 and the E2NW4SE4, SE14SW4NE14 SE14 NE14. NE14 SE14 NE14, EL NE14 NE14 sting of 100 acres.

Dated: 1-16-2000

Signature Signat

When recorded, mail to:
Name: DANIEL G. BERGEN
Address: 13088 N. 84th LANE
City/State/Zip PEORIA AZ 8538/
Space above this line for Recorder's use
NOTICE OF MINING CLAIM
1. TYPE OF NOTICE: Decation De
2. TYPE OF CLAIM: Placer Lode Relocation
3. The name and address of the locator is
Name: DANIEL BERGEN, LINDA BORGON CONTINUE STORES
Name: DANIEL BERGEN, LINDA BERGEN, GARY NEWMANN, JAMES KASARSKIS, LABRENGART Address: 13088 N. 84+h LANE City/Sate/Zip PEONIA OF STATE
City/Sate/Zip PEORIA Az 85381
4. The name of the claim is BUTT - 11C 1
5. The date of the location is SEPTEMBER 10, 1999.
feet long and
The distance from the location monument to each end of the claim in
feet in a Southwesterly direction and
direction direction
7. The general course of the claim is from the <u>Fast</u> to the <u>Ulest</u>
8 The location of the 11: 4 - Old 7 - 4 - CO
Gila and Call B:
Yava Pai County, State of Arizona Gila and Salt River Base and Meridian, Poland Junction AZ. Topographic Map, County, State of Arizona
9. If amending or relocating, the previous claim name was
recorded in D. 1. cm
page(s)
Mining District, County, State of
10. The location of the claim with reference to a natural object or permanent monument is:
the N2 SE 44 SE 44, SE 44 NF 14 SE 44 of section 28 and the
52 NW 14 SW 14 of section 1-7 consisting of 50 acres.
Dated: 9-10-1999
Lancel & Beigen (anont)
Signature
13088 N. 34th LANE Address
0_
City/State/Zip

CERTIFICATION OF VITAL RECORD

"VERIFICATION BOX" (HOLD BETWEEN THUMB AND FOREFINGER, OR BREATHE ON IT. COLOR WILL CHANGE TO BLUE AND THEN RETURN.)

STATE OF ARIZONA

(DRIGINAL
9	STATE
(COPY

STATE OF ARIZONA DEPARTMENT OF HEALTH SERVICES - OFFICE OF VITAL RECORDS DEATH NO.

COPY	CERTIFICATE OF DEA	TH D 10	البالياك -12	Q - UQ44 <u>44</u>
NAME OF A. FIRST	B. MIDDLE C. LAST	SEX	DATE OF MO	NTH DAY YEAR
DECEASED LINDA	KATHRYN BERGEN	FEMALE 2.	OCTOBER	•
RACE (e.g., white, black, American Indian, (specify tribe) etc. SPECIFY:	WAS DECEDENT OF HISPANIC ORIGIN: (SPECIFY YES OR NO)	IF YES, INDICATE MEXICAN, SPANISH, PUER CUBAN, ETC.	TO RICAN, WAS DECEA	SED EVER IN U.S. ARMED FORCES? S OR NO)
SPECIFY: WHITE	NO NO	c	5.	NO
PLACE OF A. COUNTY DEATH	B. TOWN OR CITY	INSTITUTION	E, GIVE STREET ADDRESS	D. DOA DOP EMER.
MARICOPA	PEORIA	13088 NORTH 84TH LA		☐ IN PATIENT WIFE, GIVE MAIDEN NAME)
DATE OF MONTH DAY YEAR	AGE (YEARS IF UNDER 1 YEAR IF UNDER 1 DAY LAST BIRTHDAY) MOS. DAYS HRS. MIN.	MARRIED, NEVER MARRIED, WIDOWED, DIVORCED (SPECIFY)	SPOUSE	
7. JUNE 12 1951	8A. 54 B. C.	9. MARRIED	10. DAN II	EL G. BERGEN TKIND OF BUSINESS OR INDUSTRY
STATE AND (if not in USA, name country)	CITIZEN OF WHAT SPECIFY SOCIAL SECURITIES OF WHAT SPECIFY		rking life, even if retired) MINISTRATOR	GOVERNMENT
11. OMAHA , NEBRASKA	12. U.S.A. 13	D. ZIP CODE HOW LONG IN A	UZONA2	B. EDUCATION
USUAL A. STATE B. COUNTY RESIDENCE				HIGHEST GRADE COMPLETED
15. AR I ZONA MAR I	COPA PEORIA LINSIDE CITY LIMITS? ON RESERVATION	PREVIOUS STATE OF RESIDENCE NEEDE A S.V.A.	EL CASENTAGY	SECONDARY COLLEGE
13088 NORTH 84TH LANE	INSIDE CITY LIMITS? (SPECIFY Yes or No) (SPECIFY Yes or No) (SPECIFY Yes or No)	NEDRASKA	(O-	12 2 (1-4 or 5 +)
15E. FATHER'S A FIRST	15F. 15G. B. MIDDLE C. LAST	18. MOTHER'S MAIDEN A. FIR	ST B. MIDDL	
NAME SEBASTIAN	BRECI	THERESA		BUTKUS
INFORMANT'S SIGNATURE	RELATIONSHIP TO DECEASED	ADDRESS STREET NO.	CITY AND	STATE ZIP CODE
DANIEL G. BERGEN	22. HUSBAND	23. 13088 NORTH 84TH L	ANE PEORIA	
BURIAL, CREMATION, REMOVAL, OTHER (Specify)	CEMETERY OR CREMATORY - NAME/LOCATION	EMBALME	R'S SIGNATURE	CERT. NO.
24. CREMATION 25. 10/11/200	5 26. SUNLAND CREMATORY,		NOT EMBALMED	B. CERT. NO.
FUNERAL HOME NAME			DIRECTOR or person acting	17 30/
SUNLAND MORTUARY 1582	26 DEL WEBB BLVD., SUN CITY, A	Z. 85351 29A. ►	AMINATION AND OF INVEST	MATION IN A OPINION DEATH OCCURRED
TO THE BEST OF MY KNOWLEDGE, D DUE TO THE CAUSE(S) STATED.	DEATH OCCURRED AT THE TIME, DATE AND PLACE AND	AT THE TIME, DATE AT	ID PLACE OUE TO THE PAU	SE(S) AND MANNER STATED.
30. SIGNATURE AND TITLE		SAN SIGNATURE AND TITLE		Lieus et notali
DATE SIGNED (Mo., Day, Year)	HOUR OF DEATH	DATE SIGNED (Mo., D OCTOBER	R 06, 2005	HOUR OF DEATH UNK
DOE TO THE CAUSE(S) STATED. 30. SIGNATURE AND TITLE AND TITLE DATE SIGNED (Mo., Day, Year) 31. NAME OF ATTENDING PHYSICIAN IF O	32. OTHER THAN CERTIFIER (Type or print)	PRONOUNCED DEAD	(Mo., Day, Year) ER: 04, 2005	PRONOUNCED DEAD (Hour)
99		137. UN		38. AT
NAME AND ADDRESS OF CERTIFIER, PHYSICIAN, MEDIC (Type or Print) KEVIN D. HORN, MD, 701	CAL EXAMINER OF TRIBAL LAW ENFORCEMENT AUTHORIT W. JEFFERSON ST., PHOENIX, AZ 850	(SPECIFY) X Yes No	41. Au	Marce Mars
DATE REGISTERED 2005 REG. FILE NO.	REGISTRAR'S SIGNATURE	PA PA	つうのつ	DATE REC'D. IN STATE OFFICE
42 901 - 143. 20444	INAL DISEASE OR CONDITION RESULTING IN DEATH) (ENTE			10.
THEROSCLE	ROTIC CARDIOVASCULAR DISEA	ASE /		APPROXI- MATE
SECONDITIONS, IF ANY, CONDITIONS, IF ANY, CANDITIONS, IT AND THE DEVENTS HER LEGISLATIONS OF THE CONDITIONS OF THE CANDITIONS OF T	SEQUENCE OF:			INTERVAL BETWEEN
SE OR TING ING ING ING ING ING ING ING ING ING	· · · · · · · · · · · · · · · · · · ·			ONSET
C. DUE TO OR AS A CONS	SEQUENCE OF:			DEATH
l l			TOPSY WAS CAS	SE REFERRED TO MEDICAL EXAMINER
PART II. Other significant conditions contributing to	o death but not resulting in the underlying cause given	(S)	YES (Specify Y	es or No)
MANNER OF DEATH DATE OF INJURY	MO DAY YR HOUR	INJURY AT WORK? (Specify Yes or No)	URY OCCURRED	
NATURAL HOMICIDE	53M	54. 55.		OTITE
	F INJURY (At home, farm, street, factory, office building, etc.)	WHERE LOCATED? STRE	ET ADDRESS C	TY OR TOWN STATE
51. SUICIDE UNDETERMINED 56.		57.		
SUPPLEMENTARY ENTRIES 58.				
1				

G2737893

Oct 14,2005

This is a true certification of the facts on file with the OFFICE OF VITAL RECORDS, ARIZONA DEPARTMENT OF HEALTH SERVICES, PHOENIX, ARIZONA issued under the authority of A.R.S. 36-341, and by direction of:


PATRICIA ADAMS ASSISTANT STATE REGISTRAR

This copy not valid unless prepared on a form displaying the State Seal and impressed with the raised seal of the issuing agency.

Arizona Department of Health Services

United States Department of the Interior Bureau of Land Management

BUSINESS & SUPPORT SVCS DIV 222 N CENTRAL AVE PHOENIX, AZ 85004 -2203 Phone: (602) 417-9200



Transaction #: 71641

Date of Transaction: 01/26/2000

Commodity: LOCATABLE MINERALS Subject: MINING CLAIMS

CUSTOMER: DANIEL G BERGEN 13088 N 84TH LN PEORIA,AZ 85381

LINE #	QTY	ACTION / PRODUCT	REMARKS	UNIT PRICE	TOTAL
1	1	AMENDED LOCATION SERVICE CHARGE \$5 (1930)		\$5.00	\$5.00
				TOTAL:	\$5.00

		PAYMENT INFORMATION		
1	AMOUNT:	\$5.00	POSTMARKED:	N/A
	TYPE:	CASH	RECEIVED:	01/26/2000
NAME:			***************************************	
BERGEN, DANIEL G				
	13088 N 84TH LN			
		PEORIA AZ 85381	4	

	PEMARKS
	NLMANNO
	/I
	\$ Part
- 3	
- 8	; ·

CASE SERIAL NUMBER INFORMATION				
TRNS#	LINE#	CASES		
71641	1	AMC352947		

This receipt was generated by the automated BLM Collections and Billings System and is a paper representation of a portion of the official electronic record contained therein.

Name: <u>Vaniel G. Pergeu</u>	•	:
Address: 13088 N. 84th Lane		
City/State/Zip Peoria, Arizona 85381		
ony out of the first of the second of the se	•	
	Space above this line for	Recorder's use
NOTICE OF M	NING CLAIM	
1. TYPE OF NOTICE: Location A	nendment Relocation	
		
y = -	de	
3. The name and address of the locator is	None To be less	a (ta
Name: Danie Bergen Linda Bergen, Garante Address: 13088 N. 84th Lane	Neuman James Kesarskis, L	auren Carig
City/Sate/Zip Peoria, Arizona 85381		100
4. The name of the claim is Bull Chip	PHOETHX. ARIZONA feet wide. the claim is	
5. The date of the location is <u>September 10</u> , 19		SECULIA Veneza
6. The claim is 5280 feet long and 66	feet wide.	
The distance from the location monument to each end of	he claim is $\frac{7}{2}$	E OFFICE
3200 feet in a Northerly	direction and	:10E
2300 feet in a South wester	1,	
7. The general course of the claim is from the	h to the <u>504</u>	73
8. The location of the claim is in Section $5+8$	_, Township, Range	1 W .
Gila and Salt River Base and Meridian,	Groom Creek, AZ	_ Topographic Map
Yavapai County, State of		
9. If amending or relocating, the previous claim name was	Bull Chip	
recorded in Docket(Book) 2230	page(s) 502_	
Mining District, Yava	1 8 (1)	rizona
10. The location of the claim with reference to a natural obj		
	LE ELNWY SEY, SEYS	WY NEX
525E14 NE14, NE145E14 NE14, E		
consisting of 100 acres.	•	··
Dated: 1-16-2000	Lany & Berg	on (agent)
	Signature	5
	13088 N. 84 th L	ane
		381

City/State/Zip

When recorded, mail to:

MAP UF MINING CLAIM LOCATION

1. The nam	e of the claim is	Bull	Chip				
	NE corne	er of the claim	is 131	 feet i	na Sou	<u>+h</u>	direction
to a surv	vey monument or pe	rmanent natur	al object desc	cribed as	the	SE	COPHER
	T SECTION	1 5.					- · · · · · · · · · · · · · · · · · · ·
3. The type	of location monum	ent is — Stee	el Post				· · · · · · · · · · · · · · · · · · ·
The type	of corner end monu	iments are —	Steel Posts				······································
4. The bear	ing and distance bet	ween the corne	ers of the clai	im are begin	ning at the _	NE co	rner of the claim,
	80 feet in a				ection to the		corner,
	1 <u>10</u> feet in a 190 feet in a				ection to the ection to the	SE SE	corner,
then 6	60 feet in a	West dir	ection to	The SWGO!	restiblit	othe hi	da le corner
direction	efect in a No	the direction	of the MA	DEAC NW.	cornerth	En 660 A	Arrow A
a East	direction to	AE VOORT B	begining	· ·		- TOERI	
	17 -		1 7	~	, ",	130	
	6			5~	111	4	
	\\\\\\\\\\\\\\\\\\\\\\\\\\\\\\\\\\\\\\	675			\int_{a}^{b}		;
	Mile		7	Old Dardi	rea Ranch on (~
		15		5000		3808	
							٠
				The state of the s	3	\$77	
	ight	Peak)	Loca	tion	S	
				Not	C) 2	47	
	-					477	
					W. C.	3807	•
	7000	e Doodle			Sall Collins		
	Peak	e Doodle			1000		
					18/1/1/	40/10	
	1	2)///		。刘仍竟		43	
						1	
		600		Day!		3806	
					0//0/		•
						7	
a		Water Man	A. 12. 3. 3. 17. 4. 12.		TO ALL CONTRACTOR	₹ @1-27 ₁ ;1	
	Section <u>548</u>	Town	ship <u>12 1</u>		Range	W	
	Gila and Salt		Base and N	Meridian	H	1 -	_4 \
-	1-26-20	000	U	and 2) Deigen	- (age	<u> </u>
	Dated				Signat	ure	

MINING CLAIM STATUS REPORT

Status Checked By:
MTP Checked By:
GEO Checked By:
Preadjudication By:
Final Adjudication By:

	Final Adjudication By.	100
	LEAD SERIAL NO. AMC 352947 THROUGH AMC 352948	- 1/1/1/300
	LODE PLACER While Site and the state of t	
	OVER-THE-COUNTER: MAIL: Timely Filed: YES NO	
	T_12/2 R	
PR	TATUS: PARTIALLY VOID & VOID & RIVATE MINERALS & WITHDRAWN OTHER DIMMENTS: Informed Mr. Carter that we need adoless of all the locators. The AMC 352947 = 240 acres only 5 loca	
	+MC 352948 = partially overlaps a patented M.S.	
	AMC 352947 epcon our. Must arrend. Cleusion to	
	(NSWE: 1/14/0000	

When recorded, mail to:	1
Name: Daniel G. Bergen	
Address: 13089 N. 84th Lane	
City/State/Zip Peoria, A7 85391	
	Space above this line for Regarder's use
NOTICE OF M	INING CLAIM
1. TYPE OF NOTICE: Location A	mendment Relocation
2. TYPE OF CLAIM:	ARIZONA ARIZONA
3. The name and address of the locator is	OFF ONA
Name: Danie Bergen, Linda Bergen, Gary	Newman James Kasarskis Lauren Carte
Address: 13088 N. 84th Lane	
City/Sate/Zip Peoria AZ 85381	
4. The name of the claim is Bull Chip	
5. The date of the location is <u>September 10, 19</u> 6. The claim is <u>52,80</u> feet long and 19,90	99
The distance from the location monument to each end of t	feet wide.
57 Mm	he claim is
9300	direction and
	direction
7. The general course of the claim is from the	to the Soath
8. The location of the claim is in Section	, Township 12 N, Range 1W
Gila and Salt River Base and Meridian,	Groom Creek AZ Topographic Map,
Value m. 1	Arizona Topograpine Map,
9. If amending or relocating, the previous claim name was	Bull Chip
recorded in Docket(Book)	page(s) 501
Mining District, Yavap	
10. The location of the claim with reference to a natural chica	A
ELSE 14 SE 14 of section 5 and the ES	t or permanent monument is:
SISEY4NEY4, NE 44 SE 14 NE 14, EI NEX	WIT VI LOCALIDA OF 14 NE 14
of 100 acres.	4 NEY4 of section 8 consisting
Dated: $9 - 10 - 99$	1 - 090
	Signature (agent)
•	13088 N. 94th Laur
•	Address
	Peoria, AZ 85381
	City/State/Zip

MAP OF MINING CLAIM LOCATION

1. The name of the claim is	Bull Chip			
	of the claim is 13			
to a survey monument or perm	nanent natural object de	escribed as	SE cor	<u>ner</u>
3. The type of location monumen	tis Steel Post			
The type of corner end monum	ents are Steel Pos	ts		
				. Calon alatan
4. The bearing and distance between 3980 feet in a		laim are beginning at t	o the <u>SE</u>	corner,
then 1310 feet in a			o the SW	corner,
then 1320 feet in a	South	direction t	o the SE	corner,
then <u>660</u> feet in a	west direc	tion toth? Swcor	nerthen 1980.	feeting North
direction to the NW corne then 3300 feet in a North	u then 1320 feath	A corner then 66	ofeet North	Arrow (
a East direction to the	point of begining			\neg
			0/01/8/	The state of the s
		5	4	
(XXX				•
		Old Dandrea Rand (Site)		
		3.0	3808	
				e de la companya de La companya de la co
		The same of the sa		
	Moscow Peak			
		57)) Location		
		6800		, v
			3807	
Yankee	Poodle			
Peak				
			397	
	6600	L'Esal	3806	
				•
	6470×)			
Section <u>548</u>	Township 19	Range	14/	
Gila and Salt R	Township <u>12</u>	HMeridian	1 - 1	
9-10-1999	TVCI Dasc airc	1 2 9 R	wen Pano	J-)
	•	TWW X 1 DE	Signature	

when recorded, man to:	
Name: Daniel G. Bergen	
Address: 13089 N. 84th Lane	
City/State/Zip Peoria, A7 85381	·
20,000,000,000,000,000,000,000,000,000,	
	Space above this line for Reporder's use
NOTICE OF M	
1 TYPE OF MOTICE. TV	
2 TYPE OF CLAIM. TO TO	mendment Relocation ARR
3. The name and address of the locator is	ZON ZON
Name: Danie Bergen Linda Bergen Gary	Newman James Kasarskis Lauren Carten
Address: 13088 N. 94th Lane	Homan, James Nesarskis, Lauren Carler
City/Sate/Zip Peoria AZ 85381	
4. The name of the claim is Bull Chip	
5. The date of the location is <u>September 10, 19</u> 6. The claim is <u>52-80</u> feet long and 1980	
The claim is 5230 feet long and 1930 The distance from the location monument to each end of t	
32-00 feet in a Northerly	No. of the control of
2300 feet in a Southwesterly	direction and
7. The general course of the claim is from the North	direction
0.771	to the <u>Soath</u>
C '' 1 C 1 C 1	, Township $12 N$, Range $1W$
V	Groom Creek AZ Topographic Map,
County, State of	Arizona
9. If amending or relocating, the previous claim name was	Bull Chip
recorded in Docket(Book)	page(s) <u>502</u>
Mining District, Yavap	- ITTEMA
10. The location of the claim with reference to a natural object	t or permanent monument is:
EEDE 145E14 of section 5 and the Es	-NWMSEU SFUSWUNEW
SISEY4NEX4, NEX4SEX4NEX4, E2 NEX of 100 acres.	4 NEY4 of section 8 consisting
Dated: 9-10-99	7 . 120
	Signature (agent)
• • • • • • • • • • • • • • • • • • • •	13088 N. 94th Lane
	Address
	Keoria, AZ 85381 City/State/Zip
	City/State/Zip

MAP OF MINING CLAIM LOCATION

1. The name of the claim is Bu	11 Chip		•	,
2. The <u>NE</u> corner of the cl	laim is 1320	feet in a5	outh.	direction
to a survey monument or permanent n				
of section 5.				
JF I I I I I I I I I I I I I I I I I	Steel Post		·	
The type of corner end monuments are	Steel Posts	· · · · · · · · · · · · · · · · · · ·		
4. The bearing and distance between the c	Orners of the claim are	haginning at the	15	
then <u>I told</u> rectill a 500	TL		SE comer of	
then 1310 feet in a Wes	<u>;</u>	_ direction to the	SW com	· ·
then 1320 feet in a Southern 660 feet in a West	the disculse t	_ direction to the	SE con	ner,
direction to the NW corner then	1320 feat & & Ed	est dinection to	the middle con	ner North
direction to the NW corner then then 3300 feet in a North direction to the point o	anto the Niz con	nerthen 660 fee	Y. North Arrow	√ (♦)
			,	\bigcirc
6			089	e#
×X675			4	•
	Ole	I Dandrea Ranch	7	
		(Site)	\(\frac{1}{2}\)	
		007	3808	
	に対象が			
	oscow		2	
		ocation		
		lettes Lat	72	
	6800		20	
			3807	* *
Yankee Doodle		9 10		
Peak				
			% (
666	The Park I		3806	
				•
Section <u>549</u> Town	nship 19 N	_ Range W	, ×	
Gila and Salt River	Base and Meridian	0		
9-10-1999	h land	1 & Berosen G	2-agent	
Dated	-	Signature	0	-

When recorded, mail to:	l
Name: DANIEL G. BERGEN	
Address: 13088 N. 84th LANE	
City/State/Zip PEORIA AZ 8538/	
	Space above this line for Recorder's use
, NOTICE OF MI	
1 TVDE OF MOTION. [7]	mendment Relocation
2 TVDE OF OTABLE	S S S
3. The name and address of the locator is	ED A C
Address 13.00 B. H. G. H. A. BERGEN, GA	RY NEWMAIN, JAMES KASARSKIS, LIBERFARTE
Address: 13088 N. 84th LANE City/Sate/Zip PEORIA AZ 85381	
4. The name of the claim is BUTT - UGLY	
5. The date of the location is SEPTEM BER 10.1	999.
6. The claim is 2640 feet long and 132	O feet wide
The distance from the location monument to each end of the state of th	(a)
660 feet in a South	direction and direction
7. The general course of the claim is from the	Carlos Ca
8. The location of the claim is in Section 27428	to the
Gila and Salt River Base and Meridian.	Poland Junction AZ. Topographic Map,
Yava pai County, State of	Arizona Topographic Map,
9. If amending or relocating, the previous claim name was	
recorded in Docket(Book)	
	County, State of
10. The location of the claim with reference to a natural objection 1. SEY4 SEY4 SEY4 SEY4 SEY4 SEY4 SEY4 SEY4	t or permanent monument is:
Dated: 9-10-1999	Daniel & Berger (agent)
	Signature \(\sqrt{ - O} \)
	13088 N. 84th LANE Address
	PEORIA AZ 85381 City/State/Zip

MAP OF MINING CLAIM LOCATION

1. The name of the claim is	
2. The NE corner of the claim is 2	.430 feet in a <u>South westerly</u> direction
to a survey monument or permanent natural object	t described as the SW corner of
SECTION AI	
3. The type of location monument is Steel Pos	<u>.</u>
The type of corner end monuments are Steel F	osts
	e claim are beginning at the <u>NE</u> corner of the claim,
then 660 feet in a South	direction to the corner,
	direction to the Ecenter corner,
then 660 feet in a South	direction to the <u>Scenter</u> corner dimension to the <u>Scenter</u> corner to the street street to the scenter to the scene to
in a North direction to the Niversine	then 60 feet in a East direction to the
W center corner then 660 feet in a	direction to the Sivienthen 660 feet then 660 feet in a East direction to the MAPNorth direction to the East direction to the point of beginning.
NW 2 PATER DE LA COMPANIE DE LA COMP	
	15 m 1671 25005
3812 000 28848	
	Tocation 5
NA N	
2 0 Potand walkers	J CL Bug
3811 66	
	16800
Σ	
	=======================================
33 //	34
3810	6920
BIG	BUG MESA
T 12 ½ N	
Section 17428 Township 1	2.2 N Range 1 W
	and Meridian
	hamil & Borgon Canant)
9-10-(999 Dated	Signature Signature

DEPARTMENT OF INTERIOR
BUREAU OF LAND MANAGEMENT

RUN DATE: 12/09/99

Input Parameters for Geographic Report with Land

Admin State: AZ
Geographic State: AZ
Case Disposition:
Case Type:
Commodity Code:
Pending Action:
MTR:

MTRS: 14 0120N 0010W 005,14 0120N 0010W 008,14 0122N 0010W 027,14 0122N 0010W 028

Total Rows Returned: 100

RUN TIME: 9:21 AM

NO WARRANTY IS MADE BY BLM FOR USE OF THE DATA FOR PURPOSES NOT INTENDED BY BLM Run Date: 12/09/1999 RUN TIME:9:20 AM

UNITED STATES DEPARTMENT OF INTERIOR BUREAU OF LAND MANAGEMENT

STATE: AZ

GEOGRAPHIC REPORT WITH LAND

CASETYPE	CASE DISP	<u>MER</u>	<u>TWP</u>	<u>RNG</u>	<u>SECT</u>	SUR TYP	SUR NR	<u>SUF</u>	SUBDIVISION
Serial Nur	nber: AZA 01	9102							
	e Acres: 90.00								
386300	CLOSED	14	0120N	0010W	800	1		1	POR OF NE
Serial Nur	nber: AZAR 00	036130							
	e Acres: 13.50	-							
289100	AUTHORIZED	14	0122N	0010W	027	1		1	N2,N2SW;
					028	1		1	SE;
Serial Nur	mber: AZAR 00	036131							
Total Cas	e Acres: 2.940								
289100	AUTHORIZED	14	0122N	0010W	027	1		1	NE,S2NW,N2SW;
					028	1		1	SESW,SE;
Sorial Nu	mber: AZPHX (ngeesi	F						
	e Acres: 0.100		J						
286200	AUTHORIZED		0122N	0010W	027	Α			SENE;
						Ĺ			9,10,12,14,15;
					028	Α			E2SE;
						L			16;

Page: 1

Run Date: 12/09/1999 RUN TIME:9:20 AM

UNITED STATES DEPARTMENT OF INTERIOR BUREAU OF LAND MANAGEMENT

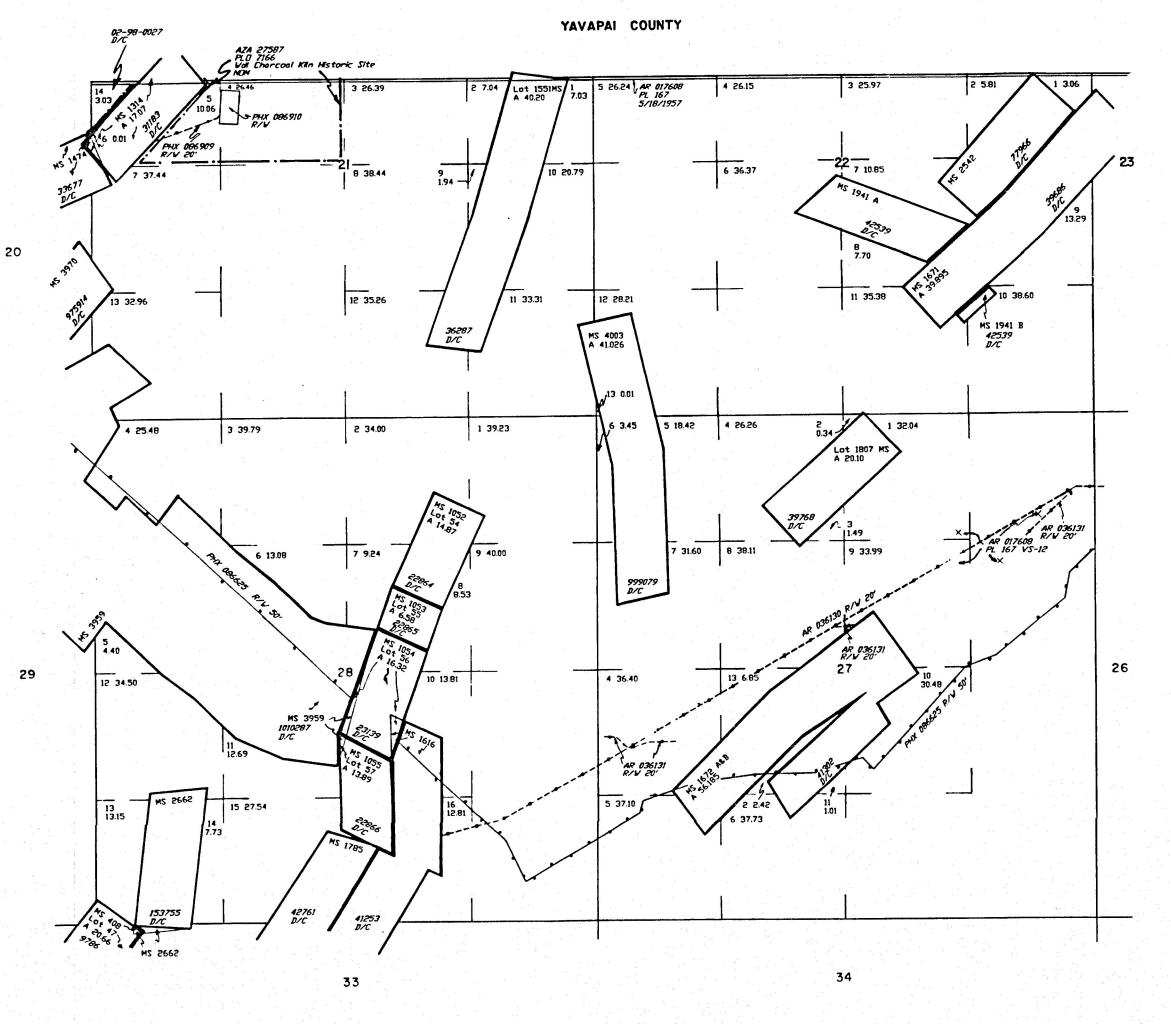
Page: 2

STATE: AZ

GEOGRAPHIC REPORT WITH LAND

CASETYPE CASE DISP MER TWP RNG SECT SUR TYP SUR NR SUF SUBDIVISION

TOWNSHIP 12/2 NORTH RANGE I WEST OF THE GILA AND SALT RIVER MERIDIAN, ARIZONA



STATUS OF PUBLIC DOMAIN LAND AND MINERAL TITLES

MTP SUPPL Sec 21,22,27,28

				0.10vCv
ESURVEY	ORIGINAL SURVEY			
RACT NO	7		SEC	3U80:VI810#
	-		╁╌┼	
	_	-	+ +	
t	_		1	
1				

FOR ORDERS EFFECTING DISPOSAL OR USE OF UNIDENTIFIED LANDS WITHDRAWN FOR CLASSIFICATION, MINERALS, WATER AND/OR OTHER PUBLIC PURPOSES, REFER TO INDEX OF MISCELLANEOUS DOCUMENTS

6 10/21/1899			4
		1	UJ
60 PL 359 Sec 20			-i
60 Pt. 359 Sec 22	2 70		
	موساليون موساليون	-	.3.
NO 2 (Arts FS)			
NU C (JUSTS / 3)		- 65	NM
	partie.	E 2000 20	* " (· · · ·
	><	2	O Print
	ARI ZUI		3
	20		777
	bu 1	 0-	- mu-
	1		
	10000	-	77
	D	**	<u> </u>
	-	N	C
			
4.5			
	access action Statement		
	* *		H-11 /
		- 1	
4		11	* *
			<u> </u>
			<u> </u>
			5. 2.
			တ
			2 P "
	-		2 → 11 1 1 1 1 1 1 1 1 1 1 1 1 1 1 1 1 1
			<u>ි ශ - </u>
			JIN 8 A 8 58
			0
			T. Committee of the com
	3		
4,			·
			P .
			-10
		1	
			8



CURRENT TO	87
12/16/1998	RE
	4 4 3 34
i.e	27 × 10
	SUPPL 3